Pioneer Valley Unified Planning Work Program

Fiscal Year 2024 October 1, 2023 to September 30, 2024







Pioneer Valley Metropolitan Planning Organization



DRAFT

Pioneer Valley Unified Planning Work Program

Fiscal Year 2024 October 1, 2023 to September 30, 2024

Draft Document April 2023

Prepared by the Pioneer Valley Planning Commission

For the Pioneer Valley Metropolitan Planning Organization

Pioneer Valley MPO Members

Name	Title	
Gina Fiandaca	Secretary and CEO of the Massachusetts Department of Transportation	
Jonathan L. Gulliver	Administrator of the Massachusetts Department of Transportation Highway Division	
Walter Gunn	Chair of the Pioneer Valley Executive Committee	
Douglas Slaughter	Chair of the Pioneer Valley Transit Authority Advisory Board	
Mayor Domenic Sarno	City of Springfield	
Mayor Joshua Garcia	City of Holyoke	
Mayor William C. Reichelt	City of West Springfield	
Mayor Nicole LaChapelle	City of Easthampton	
Roger Fuller	Chesterfield Selectboard	
James Barry	Belchertown Selectboard	
Rick Sullivan	Economic Development Council of Western Massachusetts	
Alternates		
Mayor John Vieau	City of Chicopee	
Mayor William Sapelli	Town of Agawam	
Mark Gold	Longmeadow Selectboard	
Ex-Officio (Non-Voting)		
Jeff McEwen	Federal Highway Administration	
Peter Butler	Federal Transit Administration	
Sandra Sheehan	Pioneer Valley Transit Authority Administrator	
Tina Cote	Franklin Regional Transit Authority Administrator	
William Dwyer	Chair of the Pioneer Valley Joint Transportation Committee	

Prepared in cooperation with the Massachusetts Department of Transportation, and the Federal Highway Administration and the Federal Transit Administration - U.S. Department of Transportation. The views and opinions of the Pioneer Valley Planning Commission expressed herein do not necessarily state or reflect those of the U.S. Department of Transportation.

The Pioneer Valley Metropolitan Planning Organization (PVMPO) and the Massachusetts Department of Transportation (MassDOT) comply with Title VI of the Civil Rights Act of 1964, which prohibits discrimination on the basis of race, color, or national origin (including limited English proficiency). Related federal and state nondiscrimination laws prohibit discrimination on the basis of age, sex, disability, and additional protected characteristics.

Individuals who believe they have been discriminated against may <u>file a complaint</u> with the following:

Pioneer Valley Metropolitan Planning Organization	MassDOT Title VI Specialists
MPO Title VI Specialist	Office of Diversity and Civil Rights – Title VI Unit
60 Congress Street	10 Park Plaza, Suite 3800
Springfield, MA 01104	Boston, MA 02116
Phone 413-781-6045 TTD/TTY (413-781-7168)	Phone: (857) 368-8580 or 7-1-1 for Relay Service
E-mail: <u>gmroux@pvpc.org</u>	Email: <u>MassDOT.CivilRights@state.ma.us</u>
U.S. Department of Transportation Office of Civil Rights 1200 New Jersey Avenue, SE Washington, DC 20590 Website: <u>civilrights.justice.gov/</u>	Federal Transit Administration Office of Civil Rights Attention: Complaint Team East Building, 5th Floor—TCR 1200 New Jersey Avenue, SE Washington, DC 20590 <u>FTA online complaint form</u>

The PVMPO complies with the Governor's Executive Order 526, section 4 requiring all programs, activities, and services provided, performed, licensed, chartered, funded, regulated, or contracted for by the state shall be conducted without unlawful discrimination based on race, color, age, gender, ethnicity, sexual orientation, gender identity or expression, religion, creed, ancestry, national origin, disability, veteran's status (including Vietnam-era veterans), or background.

English: If this information is needed in another language, please contact the PVPC Title VI Specialist at 413-781-6045.

Portuguese: Caso esta informação seja necessária em outro idioma, favor contar o Especialista em Título VI do PVPC pelo telefone 413-781-6045.

Spanish: Si necesita esta información en otro idioma, por favor contacte al especialista de PVPC del Título VI al 413-781-6045.

Chinese Simplified: (mainland & Singapore): 如果需要使用其它语言了解信息,请联系马萨诸塞州交通

部 (PVPC) 《民权法案》第六章专员,电话413-781-6045。

Chinese Traditional: (Hong Kong & Taiwan): 如果需要使用其它語言了解信息,請聯繫馬薩諸塞州交通部(PVPC)《民權法案》第六章專員,電話413-781-6045。

Russian: Если Вам необходима данная информация на любом другом языке, пожалуйста, свяжитесь со специалистом по Титулу VI Департамента Транспорта штата Массачусетс (PVPC) по тел:413-781-6045.

Haitian Creole: Si yon moun vle genyen enfòmasyon sa yo nan yon lòt lang, tanpri kontakte Espesyalis PVPC Title VI la nan nimewo 413-781-6045.

Vietnamese: Nếu quý vị cần thông tin này bằng tiếng khác, vui lòng liên hệ Chuyên viên Luật VI của PVPC theo số điện thoại 413-781-6045.

French: Si vous avez besoin d'obtenir une copie de la présente dans une autre langue, veuillez contacter le spécialiste du Titre VI de PVPC en composant le 413-781-6045.

Italian: Se ha bisogno di ricevere queste informazioni in un'altra lingua si prega di contattare lo Specialista PVPC del Titolo VI al numero 413-781-6045.

Khmer: របសិើ ន ន ើនើបលាក-អករតវការបកករបពតមាើននះ

សមទាកទកអកឯើកទើសលើ ពំ កទ6 របសPVPC តាមរយ:ើ លខទ រសព ទ413-781-6045

Table of Contents

EXECUTIVE SU	IMMARY	1
INTRODUCTION		
FAST ACT PLANNING FACTORS		
	JRE INVESTMENT AND JOBS ACT	
	NNING EMPHASIS AREAS	
	EY MPO VISION AND GOALS	
	E BASED PLANNING AND PROGRAMMING	
	EY METROPOLITAN PLANNING ORGANIZATION MEMBERS	
	PORTATION COMMITTEE (JTC)	
	TION PLANNING STAFF	
	PORT	
FUNDING PRO	FILE	14
WORK ELEME	NT 1 – MANAGEMENT AND CERTIFICATION OF THE 3C PROCESS	16
Task 1.1	Management of the 3C Process	16
Task 1.2	Unified Planning Work Program	
Task 1.3	Public Participation Process	
Task 1.4	Transportation Improvement Plan (TIP) Development	
Task 1.5	Title VI Planning	
Task 1.6	Environmental Justice and Justice 40 Planning	
	NT 2 - TECHNICAL SUPPORT & DATA COLLECTION	
Task 2.1 Task 2.2	Traffic Counting Regional Travel Demand Modeling/Clean Air Planning	
Task 2.2 Task 2.3	GIS, Mapping and Graphics	
Task 2.3	Information Center	
Task 2.5	Regional Pavement Management System - Data Collection	
WORK ELEME	NT 3 - REGIONAL TRANSPORTATION PLANNING	
Task 3.1	Regional Bicycle, Pedestrian and Complete Streets Planning	
Task 3.2	Regional Bicycle and Pedestrian Safety Assistance	
Task 3.3	Regional Freight Planning	
Task 3.4	Regional Congestion Management Process	
Task 3.5	Regional Pavement Management System - Project Development	32
Task 3.6	Regional Performance Measures Assessment	
Task 3.7	Regional Safety and Planning Studies	
Task 3.8 Task 3.9	Transit System Surveys and Route Implementation Regional Transit Planning	
Task 3.9 Task 3.10	Paratransit Planning Assistance	
Task 3.11	Climate Change Implementation	
Task 3.12	Green Streets and Infrastructure	
WORK ELEME	NT 4 - ONGOING TRANSPORTATION PLANNING	
Task 4.1	Implementing Our Next Future	
Task 4.2	Scenic Byways Support	
Task 4.3	Local Technical Assistance	42
ADDITIONAL P	LANNING PROJECTS	43
Local Paver	nent Management Program	43
ESTIMATED CO	OMPLETION SCHEDULE OF PLANNING ACTIVITIES - FFY 2024 UPWP	44
UPWP EQUITY	ASSESSMENT	46
PLANNING ACI	RONYMS	55
	ANSPORTATION STUDIES	
	PLETED AS PART OF THE FY 2023 UPWP	
	MARY	
	COMMENTS ON THE DRAFT UPWP	
	EMENT	
APPENDIX		
	ley Planning Commission Traffic Counting Program	
Pavement N	Ianagement System Program	62

Tables

Table 1 – FAST Act Planning Factors	
Table 2 - Regional Performance Target Status	8
Table 3 - Performance Targets for the Pioneer Valley MPO	9
Table 4 - Pioneer Valley MPO Members	11
Table 5 - Pioneer Valley Joint Transportation Committee Members and Alternates	12
Table 6 – Proposed Transportation Staff	
Table 7 – Proposed Staff Time for FY2023 UPWP	13
Table 8 – Funding by Task and Source	14
Table 9 – Transit Funding Programmed in the FY2024 UPWP	15
Table 10 – Complete Streets Funding Programmed in the FY2024 UPWP	
Table 11 – Direct Cost Breakdown for the FY2024 UPWP	
Table 12 – Estimated Product Completion Schedule	
Table 13 - Transportation Tasks by Community and Year	
Table 14 - Traffic Counts by Community and Year	52
Table 15 - Pavement Data Collection by Community and Year	53
Table 16 – Summary of Annual Funding for the Pioneer Valley Planning Commission	
Table 17 – Comments Received on the Draft FY2024 UPWP	59
Table 18 –2023 MassDOT Traffic Count Locations	63
Table 19 –2023 MassDOT Traffic Count Locations (cont.)	64

Figures

Figure 1 – Pioneer Valley MPO Map	.11
Figure 2 - Low Income and Minority Areas Map	. 48
Figure 3 - TIP Project Distribution Map	.49
Figure 4 - Transportation Planning Activities by PVPC Community Map 2015 – 2024*	. 50
Figure 5 - Regional Pavement Management Data Collection Map by Community and Federal Fiscal Year	. 54

EXECUTIVE SUMMARY

Each year, Metropolitan Planning Organizations (MPOs) are required to prepare a Unified Planning Work Program (UPWP), in cooperation with member agencies, to describe all anticipated transportation planning activities over the course of the upcoming federal fiscal year. The UPWP is an essential step in the development of a continuing, cooperative, and comprehensive (3C) transportation planning process in the Pioneer Valley Region. As the lead planning agency for the Pioneer Valley Metropolitan Planning Organization (MPO), the Pioneer Valley Planning Commission (PVPC) is responsible for developing the UPWP in cooperation with the Pioneer Valley Transit Authority, Franklin Regional Transit Authority, the Massachusetts Department of Transportation (MassDOT), and the 43 communities that comprise the region.

The UPWP also identifies the federal, state, and local funding sources used to carry out the proposed tasks. Tasks included in the UPWP were developed to advance key emphasis areas as identified by the Federal Highway Administration, the Federal Transit Administration and MassDOT. This document was prepared in compliance with the Infrastructure Investment and Jobs Act, commonly referred to as the Bipartisan Infrastructure Law (BIL), in order to address all national goals and planning factors. The BIL specifically addresses all modes of transportation and enhances many of the existing provisions and programs defined in past transportation legislation. Additional information on the BIL can be found here: https://www.fhwa.dot.gov/bipartisan-infrastructure-law/.

The UPWP is divided into the following sections:

Work Element 1 - Work Element 1 encompasses the administration and support of the 3-C transportation process. Major products under this task include the development of the TIP, the UPWP, regional public participation process, Title VI planning, Environmental Justice and Justice 40 planning.

Work Element 2 – Data collection and other planning services required to support the UPWP are included as part of Work Element 2. This work is traditionally used to assist in transportation analysis and the development of figures and tables included in technical reports. This data is also used to assist in tracking regional transportation performance measures.

Work Element 3 - This work element is comprised of transportation planning that directly supports the development of projects included in the Regional Transportation Plan (RTP) or the development of RTPs. Key studies included in Work Element 3 for FFY 2023 include:

- Task 3.1 Regional Bicycle and Pedestrian Planning supports local and regional Complete Streets
 planning to accommodate all modes of transportation. This task includes work to support Bay State Bike
 Month and the expansion of the region's on-road and off-road pedestrian and bicycle network.
- Task 3.2 Regional Bicycle and Pedestrian Safety Assistance was developed in cooperation with the Pioneer Valley Bicycle, Pedestrian and Complete Streets Sub-committee in response to increases in bicycle and pedestrian fatalities and serious injuries. This task will work with the sub-committee to identify prime locations for in-depth analyses to improve non-motorist safety.
- Task 3.3 Regional Freight Planning assists in the planning of the efficient movement of all forms of freight. A Complete Streets Assessment of Union Street in West Springfield will identify recommendations to balance the need to deliver goods to the CSX railyard with the needs of other users of Union Street.
- Task 3.4 Regional Congestion Management Process Project Development analyzes regional travel time data along major transportation corridors to confirm areas of congestion. Staff will utilize data to identify locations with a high percentage of unclassified congestion and perform analysis to identify the actual cause of congestion.
- Task 3.5 Regional Pavement Management will analyze the data collected under Task 2.5 in the communities of Agawam, Blandford, East Longmeadow, Granville, Longmeadow, Montgomery, Russell, Southampton, Southwick, Tolland, Westfield, West Springfield.
- Task 3.6 Regional Performance Measures Assessment will continue to review and assess adopted
 regional performance targets and score projects for the TIP using the regional Transportation Evaluation
 Criteria. PM1 targets will be updated by February of 2024. Regional transit targets will be updated in
 cooperation with the PVTA based on current guidance.

- Task 3.7 Regional Safety and Planning Studies will finalize a study to assess traffic operations, safety and a signal warrant analysis is proposed for the intersection of Roosevelt Avenue with Roosevelt Terrace in Springfield, MA. The interactive safety map for the region will be updated as part of this task to identify the location of completed safety studies.
- Task 3.8 Transit System Surveys and Route Implementation works in cooperation with PVTA to survey, monitor, and assess the quality of their fixed route and paratransit services.
- Task 3.9 Regional Transit Planning provides technical assistance and analysis for transit planning, operations and capital programs in cooperation with the PVTA. Under this task, PVPC will provide support for bus stop consolidation as well as new transit technologies and services.
- Task 3.10 Paratransit Planning Assistance supports the paratransit services for people with disabilities and seniors that are provided by PVTA in fulfillment of the requirements of USDOT Section 504 regulations and other planning requirements under the Americans with Disabilities Act.
- Task 3.11 Climate Change Implementation responds to the urgencies of climate change by encouraging the reduction of greenhouse gas emissions from transportation sources. As part of this task, staff will update the regional inventory of electric vehicle charging stations.
- Task 3.12 Green Streets and Infrastructure planning reduces the environmental impacts of streets, roads, and municipal infrastructure. As part of this task PVPC will develop a technical memo on preferred best management practices for green infrastructure devices included in projects funded in the TIP.

Work Element 4 – Work Element 4 consists of transportation planning activities that support the day to day operations of the regional transportation system. Key tasks included as part of Work Element 4 include Scenic Byway Planning, Regional Land Use Planning and Local Technical Assistance.

Additional Planning Projects - This section outlines activities for which funding has not yet been secured. These proposed tasks are provided for information purposes only.

INTRODUCTION

The UPWP provides an indication of regional long and short-range transportation planning objectives, the manner in which these objectives will be achieved, the budget necessary to sustain the overall planning effort, and the sources of funding for each specific program element. All tasks will be performed by the PVPC in cooperation with appropriate agencies, unless otherwise stated.

The work tasks within this UPWP are reflective of issues and concerns originating from transportation agencies at the federal, state and local levels and emphasize the development of tangible products. Several tasks are specifically targeted to implement provisions of several pieces of federal legislation, particularly the Infrastructure Investment and Jobs Act, the Clean Air Act Amendments of 1990 (CAAA) and the Americans with Disabilities Act (ADA).

The time periods, or "program years", for the various funding sources are outlined in the following chart:

Funding Source	Fiscal Period:
FHWA/FTA/MassDOT	October 1, 2023 through September 30, 2024
Ρντα	October 1, 2023 through September 30, 2024

The Pioneer Valley Metropolitan Planning Organization will consider endorsement of the Unified Planning Work Program for the Pioneer Valley MPO at their May 2023 meeting.

UPWP AMENDMENT

The descriptions of the tasks to be accomplished and the budgets for these tasks are based on the best estimate of what can be accomplished within the confines of available resources. If, in the performance of this work program, it becomes apparent that certain tasks cannot be accomplished due to changing or unforeseen circumstances, the UPWP will be amended/adjusted by redefining the scope of the tasks and/or reallocating funds among tasks. These changes will be developed in cooperation with MassDOT, the Federal Highway Administration (FHWA), the Federal Transit Administration (FTA), the Pioneer Valley Transit Authority (PVTA), and other concerned agencies as appropriate.

Amendments are defined as significant changes to the overall UPWP that require federal approval. Adjustments or administrative modifications are minor adjustments to the overall UPWP that do not require federal approval.

Upon endorsement by the MPO, the UPWP may be amended or adjusted as follows:

- Amendment with 21 day public comment period:
 - Addition or deletion of a UPWP task or sub-task.
 - Major changes to UPWP task descriptions, activities and other information.
 - Funding increases above the originally approved UPWP overall budget.
 - Funding transfers between tasks equal to or greater than 25% of the UPWP task budget.
 - o Funding increases or decreases equal to or greater than 25% of the UPWP task budget.
- Adjustments or Administrative Modifications with an approval vote from the MPO and sign-off from the Office of Transportation Planning (OTP):
 - Minor changes to UPWP task descriptions, activities and other information.
 - Funding transfers between UPWP tasks less than 25% of the UPWP task budget.
 - Funding increases or decreases less than 25% of the UPWP task budget.

TRANSPORTATION PLANNING FUNDING SOURCES

Highway Funding - MassDOT receives two types of funds from FHWA that are passed through to planning agencies to conduct 3C transportation planning activities. These funds include Metropolitan Planning funds (PL) and Statewide Planning and Research funds (SPR) and are apportioned to states on the basis of population in urbanized areas and relative to the amount of highway construction funds the state receives. MassDOT maintains annual contracts with planning agencies to conduct transportation

related planning activities within each region. These contracts utilize the PL and SPR funds received by FHWA.

Within the Pioneer Valley region the predominant source of funding from MassDOT is PL funds. In the past, unexpended funds from contract to contract were reserved in a "PL Balance" account for the region. Currently, funds not used during a program year are deobligated and may not be available for future use.

A total of \$1,693,381 in PL funds has been programmed for the FY2024 Transportation Work Program. Direct Costs are expected to vary among tasks in the UPWP and are subject to change. A total of \$30,000 has been allocated for Direct Costs in FY2024.

Transit Funding–Two types of funds are used for transit planning purposes in the Pioneer Valley region; Section 5303 and Section 5307 funds of the Federal Transit Act Amendments of 1991. Section 5303 funds are earmarked for use in planning and technical studies related to urban mass transportation. They are filtered down from the Federal Transit Administration through the MassDOT to the regional planning agencies in the Commonwealth. Beginning in FY2020, Section 5303 funding was combined with PL funding in a single contract to be administered through FHWA with MassDOT providing the required 20% match.¹ All total, \$410,462 in Section 5303 funds was transferred from FTA to FHWA for the FY2024 UPWP. The total amount of PL funds programmed for the FY2024 Transportation Work Program includes this transfer of Section 5303 funds.

Section 5307 funds can be used for planning as well as other purposes, and are distributed by the FTA on the basis of the Regional Transit Authority (RTA) service area population. The Pioneer Valley Transit Authority, using Section 5307 funds from the FTA, contracts with the PVPC for assistance on a wide range of planning activities. The required 20% local match for 5307 Funds is provided by the PVTA. A total of \$310,000 in Section 5307 funds has been programmed for the FY2023 Transportation Work Program.

The Pioneer Valley Transit Authority, the FTA Section 5307 applicant, has consulted with the Pioneer Valley Planning Commission and concurs that the public involvement process adopted by the MPO for the development of the UPWP satisfies the public hearing requirements that pertain to the development of the Program of Projects included in the Section 5307 Urbanized Area Formula Program grant application, including the provision for public notice and the time established for public review and comment.

For FTA projects that are not routine (i.e. Section 5307 applications that required environmental assessment or an environmental impact statement) the public involvement provided herein as part of the UPWP review is not sufficient. FTA will require additional public involvement prior to grant approval, as presented in the joint FHWA/FTA environmental regulations, 23 CFR-Part 771.

Other Funding Sources – Other funding sources available are typically sought to conduct specific planning activities. These funds include highway funds such as Congestion Mitigation Air Quality (CMAQ) funds and Scenic Byway funds. These funds are awarded on a competitive basis and award is not guaranteed.

Many projects completed by PVPC's Community Development and Land Use Sections are funded through the award of competitive grants and through private contracts with local communities. These sources include Municipal Incentive Grants (MIGs), Community Development Block Grants, Community Development Action Grants, and Urban Development Action Grants. The PVPC also uses community assessment dollars to supplement the local technical assistance program.

FAST ACT PLANNING FACTORS

All metropolitan planning organizations are required to incorporate ten factors into their planning process. The Pioneer Valley MPO has taken great strides to incorporate these ten factors into the Unified Planning Work Program. The Ten Planning Factors and their corresponding transportation planning tasks are shown in Table 1.

¹ The required Section 5303 match was previously provided by the PVTA. MassDOT now provides this match as part of a combined PL/5303 Contract that will be administered by FHWA.

Factor	Description	UPWP Task
1	Support the economic vitality of the metropolitan areas, especially by enabling global competitiveness, productivity, and efficiency.	Task 1.4 - Transportation Improvement Plan (TIP) development Task 3.6 – Regional Performance Measures Assessment
2	Increase the safety of the transportation system for motorized and non-motorized users.	Task 3.1 - Regional Bicycle, Pedestrian and Complete Streets Planning Task 3.2 – Regional Bicycle and Pedestrian Safety Assistance Task 3.7 - Regional Safety and Planning Studies
3	Increase the security of the transportation system for motorized and non-motorized users.	Task 3.8 - Transit System Surveys and Route Implementation Task 3.9 - Regional Transit Planning
4	Increase the accessibility and mobility of people and for freight.	Task 3.1 - Regional Bicycle, Pedestrian and Complete Streets Planning Task 3.3 - Regional Freight Planning Task 3.9 - Regional Transit Planning Task 3.10 - Paratransit Planning Assistance
5	Protect and enhance the environment, promote energy conservation, improve the quality of life, and promote consistency between transportation improvements and State and local planned growth and economic development patterns.	Task 1.5 - Title VI and Environmental Justice Task 4.1 – Implementing the Regional Land Use Plan
6	Enhance the integration and connectivity of the transportation system, across and between modes, for people and freight.	Task 3.1 - Regional Bicycle, Pedestrian and Complete Streets Planning Task 3.3- Regional Freight Planning Task 3.8 - Transit System Surveys and Route Implementation
7	Promote efficient system management and operation.	Task 3.4 - Regional Congestion Management Process Task 3.6 – Regional Performance Measures Assessment Task 3.8 Transit System Surveys and Route Implementation
8	Emphasize the preservation of the existing transportation system.	Task 3.5 - Regional Pavement Management System - Project Development Task 3.11 Climate Change Implementation
9	Improve the resiliency and reliability of the transportation system and reduce or mitigate stormwater impacts of surface transportation.	Task 3.11 - Climate Change Implementation Task 3.12 Green Streets and Infrastructure
10	Enhancing travel and tourism.	Task 3.1 - Regional Bicycle, Pedestrian and Complete Streets Planning Task 4.2 Scenic Byways Support

Table 1 – FAST Act Planning Factors

INFRASTRUCTURE INVESTMENT AND JOBS ACT

This document was prepared in compliance with the Infrastructure Investment and Jobs Act, commonly referred to as the Bipartisan Infrastructure Law (BIL). The BIL specifically addresses all modes of transportation and enhances many of the existing provisions and programs defined in past transportation legislation. The BIL continues the Metropolitan Planning Program, which establishes a cooperative, continuous, and comprehensive (3C) framework for transportation planning in metropolitan areas. This process is overseen jointly by the Federal Highway Administration (FHWA) and Federal Transit Administration (FTA).

The BIL was signed into law by President Biden on November 15, 2021. The BIL will expire on September 30, 2026.

The BIL requires each MPO to use at least 2.5% of its PL funds on specified planning activities to increase safe and accessible options for multiple travel modes for people of all ages and abilities. The Pioneer Valley MPO has included Task 3.5 - Regional Safety and Planning Studies in the UPWP for many years. This task works with federal, state and local authorities to assist in the advancement of a safe and accessible transportation system for all users and travel modes in the Pioneer Valley Region. Similarly, the BIL also requires that "states and metropolitan planning organizations use at least 2.5 percent of their planning funding on activities related to Complete Streets or travel on foot, by bike, in a vehicle or using public transit,". A number of planning tasks meet this requirement. This information is summarized in Tables 8 and 10.

FEDERAL PLANNING EMPHASIS AREAS

FHWA and FTA have established Federal Planning Emphasis Areas to assist in the implementation of the BIL and guide regional transportation planning efforts. The Federal Planning Emphasis Areas are:

- Tackling the Climate Crisis Transition to a Clean Energy, Resilient Future. Planning tasks included in the UPWP should advance strategies that help achieve the national greenhouse gas reduction goals of 50-52 percent below 2005 levels by 2030, and net-zero emissions by 2050, and increase resilience to extreme weather events and other disasters resulting from the increasing effects of climate change. Tasks included in the FFY2024 UPWP to address this Emphasis Area include: 3.11 - Climate Change Implementation and 3.12 - Green Streets and Infrastructure.
- Equity and Justice40 in Transportation Planning. The Pioneer Valley UPWP will advance racial equity and support for underserved and disadvantaged communities. The regional planning process and tasks included in the UPWP should comply with Executive Orders 13985 and 14008 and support State and MPO goals for economic opportunity in disadvantaged communities that have been historically marginalized and overburdened by pollution and underinvestment in housing, transportation, water and wastewater infrastructure, recreation, and health care. Tasks included in the FFY2024 UPWP to address this Emphasis Area include: 1.5 Title VI Planning and 1.6 Environmental Justice and Justice 40 Planning.
- Complete Streets. A complete street is safe, and feels safe, for all users and travel modes. Planning tasks
 in the UPWP should prioritize safety, comfort, and access to destinations for people who use the street
 network, including pedestrians, bicyclists, transit riders, micro-mobility users, freight delivery services, and
 motorists. Complete travel networks that prioritize safety improvements and speed management should
 be emphasized to provide an equitable and safe transportation network for travelers of all ages and
 abilities. Tasks included in the FFY2024 UPWP to address this Emphasis Area include: 3.1 Regional
 Bicycle, Pedestrian and Complete Streets Planning, 3.2 Regional Bicycle and Pedestrian Safety
 Assistance and 3.3 Regional Freight Planning.
- Public Involvement. Early, effective, and continuous public involvement brings diverse viewpoints into the transportation planning process. The use of virtual public involvement tools (VPI) is encouraged to increase opportunities for meaningful public participation in transportation planning activities included in the UPWP. Tasks included in the FFY2024 UPWP to address this Emphasis Area include: 1.3 - Public Participation Process.
- Strategic Highway Network (STRAHNET)/U.S. Department of Defense (DOD) Coordination. The MPO should coordinate transportation planning and project programming tasks with the DOD for the purpose of addressing the needs of the federal-aid highway system in meeting national and civil defense. This

includes the entire Dwight D. Eisenhower National System of Interstate and Defense Highways and other non-Interstate public highways on the National Highway System. Tasks included in the FFY2024 UPWP to address this Emphasis Area include: 1.4 - TIP Development and 2.3 – GIS, Mapping and Graphics.

- Federal Land Management Agency (FLMA) Coordination. The Pioneer Valley MPO must coordinate with
 FLMAs on transportation planning and project programming activities to ensure access routes and
 transportation services that connect to Federal lands are properly maintained. All FLMAs must be
 included in the development of the Regional Transportation Plan and Transportation Improvement
 Program. Tasks included in the FFY2024 UPWP to address this Emphasis Area include: 1.4 TIP
 Development.
- Planning and Environment Linkages (PEL). PEL is a collaborative and integrated approach to transportation decision making that considers environmental, community, and economic goals early in the transportation planning process. The UPWP should advance transportation programs and projects that serve the community's transportation needs more effectively while avoiding and minimizing the impacts on human and natural resources. Tasks included in the FFY2024 UPWP to address this Emphasis Area include: 1.4 - TIP Development.
- Data in Transportation Planning. The UPWP should address data sharing, needs, and analytics. Tasks should incorporate and advance data sharing principles to efficiently use resources and share all transportation data to improve policy and decision making at all levels. Tasks included in the FFY2024 UPWP to address this Emphasis Area include all of the tasks included in Section 2.0 Technical Support & Data Collection.

PIONEER VALLEY MPO VISION AND GOALS

The Pioneer Valley Metropolitan Planning Organization developed a vision and regional goals to provide a framework for the development of the RTP. The UPWP strives to achieve this vision by incorporating the regional goals in all planning activities.

RTP Vision

The Pioneer Valley region strives to create and maintain a safe, dependable, resilient, environmentally sound, and equitable transportation system for all. We pledge to balance performance based strategies and projects that promote sustainable development, reduced use of fossil fuels, healthy and livable communities, provide for efficient movement of people and goods, advance economic vitality and enhance connectivity in the region.

REGIONAL GOALS

- 1. Safety
- 2. Operations and Maintenance
- 3. Environment
- 4. Coordination
- 5. Energy Efficiency
- 6. Cost Effectiveness
- 7. Intermodal Access
- 8. Multimodal Choices
- 9. Economic Productivity
- 10. Quality of Life
- 11. Environmental Justice
- 12. Land Use
- 13. Climate Change

For a complete description of the regional goals, please visit <u>http://www.pvpc.org/sites/default/files/Chapter%201%20-%20Introduction.pdf</u>.

PERFORMANCE BASED PLANNING AND PROGRAMMING

The FAST Act requires MPOs, in collaboration with the state DOT and transit agencies, to formally establish targets for performance measures aligned with the national goals. Performance Based Planning and Programming (PBPP) refers to the application of performance management within the parameters of the FAST Act to achieve desired outcomes for the multimodal transportation system. It is intended advance transportation investments based on their ability to meet established goals. This includes setting targets for the performance measures identified in the FAST Act.

Performance measures are intended to monitor and track performance over time and assess the effectiveness of projects and strategies in meeting the national goal areas. In the Pioneer Valley region, performance based planning methods have been used in the development of the Transportation Evaluation Criteria to program projects as part of the Regional Transportation Improvement Program for many years.

USDOT implemented the federal PBPP requirements through a series of phased rulemakings. At the conclusion of this rulemaking process, the Commonwealth of Massachusetts has twelve months to establish statewide performance targets for each required federal performance measure. The Pioneer Valley MPO has 180 days from the date of Commonwealth's adoption of the statewide performance targets or establish their own regional performance targets.

The Federal Transit Administration has finalized a rule to define requirements for transit asset management. This rule requires public transportation providers to develop and implement transit asset management (TAM) plans. TAM plans must include an asset inventory, condition assessments of inventoried assets, and a prioritized list of investments to improve the state of good repair of capital assets. This rule also establishes state of good repair standards and four state of good repair performance measures.

Public Transportation Agency Safety Plans (PTASP) were authorized by the MAP–21 legislation. Under this rule, operators of public transportation systems that receive Federal financial assistance under 49 U.S.C. Chapter 53 such as the PVTA, must develop and implement a PTASP to help ensure that public transportation systems are safe nationwide. The PTASP must include four main elements: (1) Safety Management Policy, (2) Safety Risk Management, (3) Safety Assurance, and (4) Safety Promotion.

Final Rule	Effective Date	Status	Updated
Safety Performance Measures (PM1)	April 14, 2016	MPO adopted state targets on January 24, 2023	Annually
Pavement/Bridge Performance Measures (PM2)	May 20, 2017	MPO adopted state targets on February 28, 2023	Every Two Years
System Performance Measures (PM3)	May 20, 2017	MPO adopted state targets on February 28, 2023	Every Two Years
Transit Asset Management Plan (TAM)	July 26, 2016	MPO adopted PVTA TAM Plan Targets on September 27, 2022	Every Four Years
Public Transportation Agency Safety Plan (PTASP)	November 18, 2020	MPO adopted PVTA – PTASP on May 24, 2022	Annually

As can be seen from the above table, the Pioneer Valley MPO has elected to adopt the State performance targets for PM1, PM2 and PM3. The MPO will continue to work in close collaboration with the PVTA to incorporate their TAM and PTASP performance targets into the regional transportation planning process. The UPWP includes specific tasks to support the performance based planning and programming for the Pioneer Valley MPO. The latest performance targets for each adopted performance measure are presented in the following table.

Rule	Performance Measure	Target
PM1	Total Number of Fatalities	Reduce the Total Number of Fatalities to 355 or less statewide with an overarching goal of zero fatalities.
PM1	Rate of Fatalities per 100 Million Vehicle Miles Traveled (VMT)	Reduce the Rate of Fatalities to 0.59/100 million VMT or less statewide with an overarching goal of zero fatalities/100 million VMT.
PM1	Total Number of Serious Injuries	Reduce the Total Number of Serious Injuries to 2569 or less statewide.
PM1	Rate of Serious Injuries per 100 Million VMT	Reduce the Rate of Serious Injuries to 4.25/100 million VMT or less statewide.
PM1	Total Number of Non-Motorized Fatalities and Serious Injuries	Do not exceed 437 for the Total Number of Non-Motorized Fatalities and Serious Injuries statewide with an overarching goal of zero fatalities.
PM2	Percentage of pavement of the Interstate System in Good condition	Maintain a condition of 70% or better for 2023 and 2025
PM2	Percentage of pavement of the Interstate System in Poor condition	Maintain a condition of 2% or less for 2023 and 2025
PM2	Percentage of pavement of the non-Interstate NHS in Good condition	Maintain a condition of 30% or better for 2023 and 2025
PM2	Percentage of pavement of the non-Interstate NHS in Poor condition	Maintain a condition of 5% or less for 2023 and 2025
PM2	Percentage of NHS bridges classified in Good condition	Maintain a condition of 16% or better for 2023 and 2025
PM2	Percentage of NHS bridges classified in Poor condition	Maintain a condition of 12% or less for 2023 and 2025
PM3	Level of Travel Time Reliability (LOTTR) on the Interstate System	Maintain a LOTTR at or above 74% statewide for the Interstate System in 2023 and above 76% for 2025
PM3	Level of Travel Time Reliability (LOTTR) on non- Interstate NHS	Maintain a LOTTR at or above 85% statewide for the non- Interstate NHS in 2023 and above 87% in 2025
PM3	Level of Truck Travel Time Reliability (TTTR)	Maintain a TTTR of 1.80 or better statewide for the Interstate System in 2023 and 1.75 or better in 2025
PM3	Peak Hour Excessive Delay (annual hours per capita)	Do not exceed 6.5 annual hours per capita in the Springfield Urbanized Area for 2023 and 6 annual hours in 2025
PM3	Percentage of Non Single Occupant Vehicle (SOV) Travel	Maintain at least 22.17% for Non-SOV Travel in the Springfield Urbanized Area for 2023 and 22.24% for Non- SOV Travel in 2025
PM3	On-road mobile source emissions from projects funded under the Congestion Mitigation and Air Quality Program (CMAQ) for City of Springfield	Currently no CMAQ projects programmed in the City of Springfield.
ТАМ	Percent of revenue vehicles by asset class that have met or exceeded their Useful Life Benchmark (ULB)	Articulated Bus = 0%, Bus = 32%, Cutaway Bus = 39%,
ТАМ	Percent of vehicles that have met or exceeded their Useful Life Benchmark (ULB)	Automobiles = 100% Trucks and other Rubber Tire Vehicles = 27%
ТАМ	Percent of facilities with a condition rating below 3.0 on the FTA Transit Economic Requirements Model (TERM) Scale	Administrative and Maintenance = 0% Passenger and Parking = 0%
PTASP	Total Number of Fatalities	Target of 0 Fatalities
PTASP	Total Number of Serious Injuries	Target of 0 Serious injuries
PTASP	Fixed Route miles between breakdowns	Target of 19,500 miles
PTASP	Paratransit miles between breakdowns	Target of 34,500 miles
PTASP	Fixed Route preventable accidents/100,000 miles	Target of 1.5
PTASP	Paratransit preventable accidents/100,000 miles	Target of 0.7

PIONEER VALLEY METROPOLITAN PLANNING ORGANIZATION MEMBERS

The Pioneer Valley Metropolitan Planning Organization (MPO) implements and oversees the 3C transportation planning process in the Pioneer Valley region. The objective of the **3C** transportation planning process is to assist, support, and provide the capability to maintain an open **comprehensive**, **cooperative**, **and continuing** transportation planning and programming process at all levels of government in conformance with applicable federal and state requirements and guidelines. The Pioneer Valley MPO was restructured in August of 2006 to enhance the role of the local communities in the transportation planning process and allow local MPO members to represent subregional districts respective to community size and geographic location.

- The Secretary and CEO of the Massachusetts Department of Transportation
- The Administrator of the Massachusetts Department of Transportation Highway Division
- The Chairman of the Pioneer Valley Planning Commission
- The Chairman of the Pioneer Valley Transit Authority Advisory Board
- The President and CEO of the Western Massachusetts Economic Development Council (EDC)
- The Mayors of two of the following three (3) urban core cities:

Chicopee	Holyoke	Springfield

• The Mayor or a Selectman of one of the following four (4) cities and towns:

Agawam	Southwick	Westfield
West Springfield		

• The Mayor, Selectman, or Town Councilor of one of the following five (5) cities and towns:

Amherst	Easthampton	Hadley
Northampton	South Hadley	

• A Selectman or Town Councilor from one of the following fourteen (14) suburban and rural towns:

Belchertown	Brimfield	East Longmeadow
Granby	Hampden	Holland
Longmeadow	Ludlow	Monson
Palmer	Pelham	Wales
Ware	Wilbraham	

• A Selectman of one of the following seventeen (17) suburban and rural towns:

Blandford	Chester	Chesterfield
Cummington	Goshen	Granville
Hatfield	Huntington	Middlefield
Montgomery	Plainfield	Russell
Southampton	Tolland	Westhampton
Williamsburg	Worthington	

In addition, the Administrator of the Pioneer Valley Transit Authority, the Administrator of the Franklin Regional Transit Authority, the Joint Transportation Committee (JTC) Chair, and one representative each from the Federal Highway Administration (FHWA), the Federal Transit Administration (FTA), the five (5) alternate community MPO representatives, and one representative each from both the Massachusetts Department of Transportation Highway Division District One and District Two Offices shall be considered ex-officio, non-voting members of the Pioneer Valley MPO. Alternate members shall be additional chief elected officials from each of the above-cited categories of communities and he/she shall be eligible to attend, participate and vote at MPO meetings in the event that the primary member cannot attend.

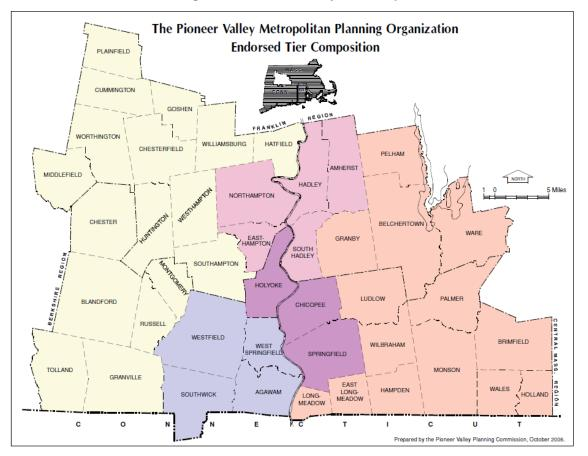
http://pvmpo.pvpc.org/mou-for-pioneer-valley-metropolitan-planning-organization/

Table 4 - Pioneer Valley MPO Members

Name	Title
Gina Fiandaca	Secretary and CEO of the Massachusetts Department of Transportation
Jonathan L. Gulliver	Administrator of the Massachusetts Department of Transportation
	Highway Division
Walter Gunn	Chairman of the Pioneer Valley Executive Committee
Douglas Slaughter	Chairman of the Pioneer Valley Transit Authority Advisory Board
Mayor Domenic Sarno	City of Springfield
Mayor William C. Reichelt	City of West Springfield
Mayor Joshua Garcia	City of Holyoke
Mayor Nicole LaChapelle	City of Easthampton
Roger Fuller	Chesterfield Selectboard
James Barry	Belchertown Selectboard
Rick Sullivan	Economic Development Council of Western Massachusetts
Alternates	
Mayor John Vieau	City of Chicopee
Mayor William Sapelli	Town of Agawam
Mark Gold	Longmeadow Selectboard
Ex-Officio (Non-Voting)	
Jeff McEwen	Federal Highway Administration
Deter Dutler	

Jeff McEwenFederal Highway AdministrationPeter ButlerFederal Transit AdministrationSandra SheehanPioneer Valley Transit Authority AdministratorTina CoteFranklin Regional Transit Authority AdministratorWilliam DwyerChair of the Pioneer Valley Joint Transportation Committee

Figure 1 – Pioneer Valley MPO Map



JOINT TRANSPORTATION COMMITTEE (JTC)

The JTC is a committee comprised of representatives of local, regional and state governments, as well as private groups and individuals involved in providing transportation facilities, services, and/or planning. The JTC was established by the 3C Memorandum of Understanding for the purpose of incorporating citizen participation in the transportation planning process. It is a forum to guide transportation planning activities, transportation investments through the TIP and as an advisory body to the MPO.

Community	Member	Alternate
Agawam	Michelle Chase	Michael Albro
Amherst	Guilford Mooring	Jason Skeels
Barnes Municipal Airport	Christopher Willenborg	Vacant
Belchertown	Steven Williams	Gary Brougham/Douglas Albertson
Blandford	Vacant	Vacant
Brimfield	Judith Carpenter	Vacant
Chester	Carl Baldasaro	Vacant
Chesterfield	Matt Smith	Vacant
Chicopee	Elizabette Batista	Doug Ellis
Cummington	Alan Taylor	Vacant
East Longmeadow	Mark Berman	Bruce Fenney
Easthampton	Dan Murphy	Diane Rossini
Goshen	Dan Scaparotti	Peri Hall
Granby	David Derosiers	Vacant
Granville	Doug Roberts	Mathew Streeter
Hadley	Bill Dwyer	Scott McCarthy
Hampden	Vacant	Vacant
Hatfield	Phil Genovese	Garrett Barry
Holland	Brian Johnson	Larry Mandell
Holyoke	Kris Baker	Jeffrey Burkott
Huntington	Charles Dazelle	Vacant
Longmeadow	Timothy Keane	Vacant
Ludlow	Jim Goodreau	Marc Strange
MassBike	Gary Briere	Alexis Hosea-Abbott
MassDOT District 1	Mark Moore	Peter Frieri
MassDOT District 2	Paula Simmons	Daryl Amaral
Middlefield	Rodney Savery, Jr.	Vacant
Mobility Impaired Representative	Carmen Rosado (STAVROS)	Vacant
Monson	Benjamin Murphy	Jennifer Wolowicz
Montgomery	Curtis Bush, Jr.	Vacant
Northampton	Carolyn Misch	Maggie Chan
Palmer	Matthew Morse	Ryan_McNutt
Pelham	Rick Adamcek	Vacant
Pedestrian Representative	Betsy Johnson - Walk Springfield	Dan Call – Westfield Greenway
Peter Pan Bus Lines	Peter Picknelly, Jr.	Vacant
Pioneer Valley Railroad	David Pederson	Vacant
Pioneer Valley Transit Authority	Paul Burns	Vacant
Plainfield	Walter Jennings.	Vacant
Russell	Thomas Kulig	John Hoppe
South Hadley	Lisa Wong	Vacant
Southampton	Randall Kemp	Vacant
Southwick	Randy Brown	Richard Grannells
Springfield	Andrew Krar	Christopher Cignoli/Peter Shumway
Tolland	James Deming	Kate Donovan
University of Massachusetts	Vacant	Vacant
Wales	Bruce Cadieux	Vacant
Ware	Geoff McAlmond	Stuart Beckley
Western Massachusetts EDC	Vacant	Vacant
Westfield	Allison McMordie	Vacant
Westhampton	Bill Jablonski	Douglas FInn
West Springfield	Robert Colson	Connor Knightly
Wilbraham	Tonya Bosch	Dena Grochmal
Williamsburg	Daniel Banister	Nick Dines
Worthington	Charley Rose	Peggy O'Neal

Table 5 - Pioneer Valley Joint Transportation Committee Members and Alternates

TRANSPORTATION PLANNING STAFF

The Pioneer Valley Planning Commission employs a total of nine full-time transportation planners, one part time transportation planner, and at least one part-time transportation intern.

Name	Title
Rana Al Jammal	Senior Transportation Planner - Specialist
Alexander Forrest	Transit Planner
Amir Kouzehkanani	Principal Transportation Planner – Manager
Peter Kuusisto	Transit Planner
Andrew McCaul	Senior Transportation Planner
Jeffrey McCollough	Senior Transportation Planner - Specialist
Khyati Parmar	Senior Transportation Planner
Dana Roscoe	Principal Planner - Section Head
Gary Roux	Principal Planner - Section Head
Vacant	Senior Transit Planner

Table 6 – Proposed Transportation Staff

STAFFING REPORT

The following PVPC staff members are expected to work on the FY2024 Unified Planning Work Program. The percentage of each staff member's time devoted to Transportation Planning Tasks as part of our MassDOT 3C and Section 5303 contracts is approximated under "% Time on Transportation".

<u>Staff</u>	Position	<u>% Time on Transportation</u>
Rana Al Jammal	Senior Transportation Planner - Specialist	85%
Ray Centeno	Graphics Designer	20%
Kenneth Comia	Deputy Director of Land Use and Environment	10%
Jacob Dolinger	GIS Specialist	20%
Alexander Forrest	Transit Planner II	20%
Patty Gambarini	Chief Environmental Planner	12%
Molly Jackson-Watts	Principal Planner/Manager of Regional	15%
Amir Kouzehkanani	Principal Transportation Planner - Manager	76%
Peter Kuusisto	Transit Planner II	60%
Karen Martin	Senior Land Use Planner II	10%
Andrew McCaul	Senior Transportation Planner I	95%
Jeffrey McCollough	Senior Transportation Planner - Specialist	80%
Khyati Parmar	Senior Transportation Planner II	88%
Catherine Ratte	Director of Land Use and Environment	11%
Dana Roscoe	Principal Planner – Section Head	95%
Gary Roux	Principal Planner – Section Head	80%
Jakob Tilsch	Data Analyst	25%
Transportation Intern	Intern	100%
Data Intern	Intern	25%
Vacant	Senior Transit Planner	20%
Vacant	GIS/Cartographic – Section Head	25%

Table 7 – Proposed Staff Time for FY2023 UPWP

Staff members that are estimated to spend less than 10% of their time on tasks associated with the MassDOT 3C and Section 5303 contracts must be approved by the MassDOT Office of Transportation Planning.

FUNDING PROFILE

3.4

3.5

3.6 3.7

3.8

3.9

3.10

3.11

4.1

4.2

4.3

Development

	•				
	Total	FHWA 3C PL	MassDOT 3C Match	Local Match	PVTA S. 5307
1.0 Management & Certification of the 3C Process					
1.1 Management of the 3C Process	49,544	39,635	9,909		
1.2 Unified Planning Work Program	21,875	17,500	4,375		
1.3 Public Participation Process	40,000	32,000	8,000		
1.4 TIP Development	143,750	115,000	28,750		
1.5 Title VI Planning	43,750	35,000	8,750		
1.6 Environmental Justice and Justice 40 Planning	43,750	35,000	8,750		
Subtotal of Section 1.0	342,669	274,135	68,534	0	0
2.0 Technical Support & Data Collection					
2.1 Traffic Counting	57,500	46,000	11,500		
2.2 Regional Travel Demand Modeling/Clean Air Planning	93,750	75,000	18,750		
2.3 GIS, Mapping and Graphics	102,000	69,600	17,400		12,000
2.4 Information Center	42,000	33,600	8,400		
2.5 Regional Pavement Management System - Data Collection	57,500	46,000	11,500		
Subtotal of Section 2.0	352,750	270,200	67,550	0	12,000
3.0 RTP Planning					
3.1 Regional Bicycle, Pedestrian and Complete Streets Planning*	81,250	65,000	16,250		
3.2 Bike and Pedestrian Safety Study*	40,000	32,000	8,000		
3.3 Regional Freight Planning*	31,250	25,000	6,250		

87,500

81,250

18,750

137,500

322,500

344,837

38,125

17,500

12,500

35,000

5.000

25,000

65.000

30.000

70,000

65,000

15,000

110,000

155,000

155,870

17,500

14,000

10,000

734,370

28,000

20,000

52.000

24.000

1,354,705

4.000

17,500

16,250

3,750

27,500

38,750

38,967

4,375

3,500

2,500

183,592

7,000

1.000

5,000

13.000

6.000

338,676

Table 8 – Funding by Task and Source

ΡΥΤΑ

S. 5307 Match

0

3,000

3,000

25,750

30,000

3,250

59,000

0

62,000

103,000

120,000

13,000

0

0 236,000

0 248.000

0

MassDOT S. 5303 match is 20% of total program amount. PVTA S. 5307 match is 20% of total program amount.

Subtotal of Section 4.0

Subtotal of Section 3.0 1,212,962

Task that funds activities related to Complete Streets

Regional Congestion Management Process

Regional Performance Measures Assessment

Transit System Surveys & Route Implementation

Regional Safety and Planning Studies

Paratransit Planning Assistance

Climate Change Implementation

Regional Transit Planning*

3.12 Green Streets and Infrastructure

4.0 Ongoing Transportation Planning Implementing Our Next Future

Scenic Byways Support

MassDOT 3C Direct Costs

Local Technical Assistance

Regional Pavement Management System - Project

Funding estimates for FY2024 for federal PL funds were provided to the Pioneer Valley MPO by the MassDOT Office of Transportation Planning. All total, \$1,693,381 in PL funding was programmed in the FY2024 UPWP. This includes a total of \$410,462 in former Section 5303 funds that was transferred from FTA to FHWA. PVPC also receives a total of \$310,000 in Section 5307 funds under contract with PVTA.

Program Sum 2,003,381

A total of \$720,462 is programmed in the FY2024 UPWP for transit planning. This represents the total of the Section 5307 funding received from PVTA and the Section 5303 funding transferred from FTA to FHWA as follows:

Plan	ning Task	Transit Funding Programmed
2.3	GIS, Mapping and Graphics	\$15,000
3.8	Transit System Surveys & Route Implementation	\$322,500
3.9	Regional Transit Planning	\$344,837
3.10	Paratransit Planning Assistance	\$38,125
	Total	\$720,462

Table 9 – Transit Funding Programmed in the FY2024 UPWP

A provision in the Bipartisan Infrastructure Law (BIL) requires that "states and metropolitan planning organizations use at least 2.5 percent of their planning funding on activities related to Complete Streets or travel on foot, by bike, in a vehicle or using public transit," The Pioneer Valley MPO estimates that \$70,00 in Complete Streets planning activities have been programmed in the UPWP. Tasks that fund activities related to Complete Streets have been marked with an asterisk in Table 8. Table 10 provides more detail in how Complete Streets related activities are funded in the FY2024 UPWP.

 Table 10 – Complete Streets Funding Programmed in the FY2024 UPWP

Planning Task		Transit Funding Programmed
3.1	Regional Bicycle, Pedestrian and Complete Streets Planning	\$40,000
3.2	Bike and Pedestrian Safety Study	\$10,000
3.3	Regional Freight Planning	\$5,000
3.9	Regional Transit Planning	\$15,000
	Total	\$70,000

A total of \$30,000 is programmed in the FY2024 UPWP for direct costs. Direct expenses greater than \$1,000 require approval in advance of the purchase from MassDOT. Direct costs are estimated as follows:

Table 11 – Direct Cost Breakdown for the FY2024 UPW	Ρ
---	---

Direct Cost	Amount
Computer Equipment and Software	\$11,500
Traffic Counting Equipment and Supplies	\$3,400
Parking, Tolls, Mileage Reimbursement	\$10,000
Professional Development	\$1,500
Translation Services	\$1,000
Advertising	\$1,000
Postage	\$100
Printing	\$1,000
Miscellaneous	\$500
Total	\$30,000

WORK ELEMENT 1 – MANAGEMENT AND CERTIFICATION OF THE 3C PROCESS

This work element encompasses the administration and support of the 3C transportation process and has been divided into the following tasks for FY 2024.

Task 1.1 Management of the 3C Process

OBJECTIVE:

To assist, support, and facilitate an open Comprehensive, Cooperative, and Continuing (3C) transportation planning and programming process at all levels of government in conformance with federal and state requirements as described in the 3C Memorandum of Understanding.

PREVIOUS WORK:

- 1. Management of the 3C process using previous Unified Planning Work Programs, transportation plans, Memorandum of Understanding, and Annual Review Reports.
- 2. 2023 Federal Certification Review of the Pioneer Valley MPO

PROPOSED ACTIVITIES:

- 1. Provide liaisons on transportation related matters between PVPC communities, PVTA, private transportation providers, abutting regions, the State of Connecticut, and other organizations at the regional, state, and federal levels.
- 2. Work with the Metropolitan Planning Organization (MPO) and its constituent members. Present transportation plans, studies and programs developed through the 3C public participation process for appropriate MPO action.
- 3. Coordinate required MPO caucuses to solicit recommendations for local MPO members.
- 4. Provide technical assistance to the Joint Transportation Committee and subgroups thereof.
- 5. Participate in the Massachusetts Transportation Managers Group to improve the quality and operation of the transportation planning process.
- 6. Review and comment on federal and state transportation-related plans, programs, regulations, and guidelines.
- 7. Provide transportation planning services in support of the PVPC's comprehensive planning programs.
- 8. Participate in informational transportation programs and courses. Review literature on new transportation planning procedures.

PRODUCTS:

- 1. Technical memoranda and reports as needed.
- 2. Monthly Invoices (completed monthly).
- 3. Updates to certification documents as required.
- 4. MPO meeting minutes (completed monthly).

<u>Source</u>	<u>Budget</u>	Est. Staff Effort
FHWA PL (80%)	\$ 39,635	20 weeks
MassDOT (20% match)	\$ 9,909	5 weeks
TOTAL	\$49,544	25 weeks
Direct Labor Indirect Costs	\$22,272 \$27,272	

Task 1.2 Unified Planning Work Program

OBJECTIVE:

To prepare and maintain a regional Unified Planning Work Program (UPWP) of state and federally funded transportation planning activities. The UPWP will include a summary of the estimated funding source(s) for each task and be completed in conformance with applicable federal, state, and regional guidelines.

PREVIOUS WORK:

1. Pioneer Valley Unified Work Programs 1974 - 2023.

PROPOSED ACTIVITIES:

- 1. Review and amend relevant portions of the PVPC's UPWP to meet new planning requirements and/or circumstances pertinent to the region's transportation sector. Circulate revisions to the appropriate agencies for review and/or endorsement.
- 2. Develop a new UPWP for the Pioneer Valley MPO covering the next federal fiscal year. The development of a new UPWP will be prepared in cooperation with the Regional Joint Transportation Committee (JTC) and MPO and subject to the current Public Participation Plan.
- Update the Environmental Justice and Title VI Equity Analysis of the geographical distribution of UPWP planning activities in the PVPC region.
- 4. Perform outreach to member communities to identify potential transportation planning activities for inclusion in the UPWP.

PRODUCTS:

- 1. Amendments to the current UPWP as necessary.
- 2. UPWP for the next program year (FFY 2025). The estimated completion date is May 2024. Public engagement is estimated to begin in March 2024.

<u>Source</u>	Budget	Est. Staff Effort
FHWA PL (80%)	\$17,500	8 weeks
MassDOT (20% match)	\$ 4,375	2 weeks
TOTAL	\$21,875	10 weeks
Direct Labor Indirect Costs	\$ 9,834 \$12,041	

Task 1.3 Public Participation Process

OBJECTIVE:

To provide the public with complete information, timely notice, full access to key decisions and opportunities for early and continuing involvement in the 3C process in compliance with the BIL. Early, effective, and continuous public involvement brings diverse viewpoints into the decision-making process. Expand the regional process to encourage participation from community-based organizations and underrepresented populations.

Integrating Virtual Public Involvement (VPI) tools into the overall public involvement approach while ensuring continued public participation by individuals without access to computers and mobile devices. Virtual tools provide increased transparency and access to transportation planning activities and decision-making processes.

PREVIOUS WORK:

- 1. Expanded stakeholder outreach and capacity building.
- 2. Updated JTC Bylaws.
- 3. Survey of JTC, MPO, local partners and stakeholders on outreach and communication strategies to improve and expand participation Survey of virtual public engagement.

PROPOSED ACTIVITIES:

- 1. Apply the Public Participation Process to transportation programs and tasks to: prepare for public meetings; attend public meetings; perform outreach to increase public participation; inform and educate residents and employers of the region about transportation legislation and PVPC products.
- 2. Update and revise the MPO online content to maintain current information on transportation studies and ongoing projects.
- 3. Explore opportunities to engagement with non-traditional partners including representation from public health organizations/groups.
- 4. Network with social service agencies, neighborhood groups and community organizations to enhance existing outreach.

PRODUCTS:

- 1. Meeting minutes (as necessary).
- 2. Press releases for transportation projects (as necessary).
- 3. Web based information distribution (as necessary).

Source	Budget	Est. Staff Effort
FHWA PL (80%)	\$32,000	16 weeks
MassDOT (20% match)	\$ 8,000	4 weeks
TOTAL	\$40,000	20 weeks
Direct Labor	\$17,982	
Indirect Costs	\$22,018	

Task 1.4 Transportation Improvement Plan (TIP) Development

OBJECTIVE:

PVPC Staff with the assistance of the JTC and MassDOT will update the materials needed for the MPO to develop the 2025 – 2029 TIP. To complete this task, staff will work with the project proponents to update project scoring, review all materials with the JTC and provide the updated materials to the MPO for the purpose of programming projects to achieve the regional performance targets. Additionally, staff will assist PVTA with development of the transit eSTIP.

PREVIOUS WORK:

- 1. Pioneer Valley Transportation Improvement Programs 1974 2024
- 2. Updates to the Transportation Improvement Program Database
- 3. Annual Transportation Evaluation Criteria (TEC) Forms Update
- 4. Annual project ranking to assist in populating the Draft TIP.
- 5. Update TEC form template
- 6. Posting the Annual Listing of Obligated projects on PVPC website.

PROPOSED ACTIVITIES:

- 1. Continue to use the eSTIP to develop the 2025-2029 TIP.
- 2. Assist communities with the development of new TIP projects through the MassDOT MaPIT intake tool. Attend training for updates to the project intake tool as necessary.

- 3. Assist the JTC in utilizing project evaluation criteria to develop a financially constrained project listing for each program year.
- 4. Perform air quality conformity and Greenhouse Gas emissions calculations.
- 5. Conduct a regional equity analysis for all programmed projects.
- 6. Conduct appropriate public participation for the TIP consistent with the public participation plan for the region.
- 7. Conduct formal TIP amendments and adjustments in consultation with the MPO as necessary.
- 8. Provide links on the PVPC web site for communities to access current as well as archived TIP documents and project information.
- 9. Assist PVTA as necessary with the eSTIP.
- 10. Posting of the Annual Listing of Obligated projects on PVMPO website per federal requirements.

PRODUCTS:

- 1. FFY 2025 2029 Transportation Improvement Program. The estimated completion date is May 2024. Public engagement is estimated to begin in February 2024.
- 2. TIP Amendments and Adjustments as necessary.
- 3. Summary of comments received during public review for all TIP documents and amendments. As necessary.
- 4. Ranked list of evaluated TIP projects, with corresponding TEC sheets. March 2024.

<u>Source</u>	<u>Budget</u>	Est. Staff Effort
FHWA PL (80%)	\$115,000	56 weeks
MassDOT (20% match)	\$ 28,750	14 weeks
TOTAL	\$143,750	70 weeks
Direct Labor Indirect Costs	\$ 64,621 \$ 79,129	

Task 1.5 Title VI Planning

OBJECTIVE:

In compliance with Federal Statutes this task assists PVPC in identifying Title VI responsibilities as part of its transportation planning process. This task addresses the goals of the RTP and the region's Language Access Plan (LAP) to enhance the existing public participation process, better identify protected populations, and develop performance measures to evaluate transportation deficiencies, benefits, and burdens.

PREVIOUS WORK:

- 1. Update to the regional Four Factor analysis.
- 2. Developed public notices for transportation products that comply with the region's LAP.
- 3. Updated and submitted revised Title VI program to MassDOT Office of Diversity and Civil Rights (ODCR) and FTA.
- 4. Reporting to MassDOT on EJ, Title VI and LEP.

PROPOSED ACTIVITIES:

- 1. Revise and update the email database of community contacts for non-profit and community-based organizations.
- Continue use of the MassDOT "Engage Tool" to improve public outreach and interaction with the public. Staff will continue to identify new stakeholders and meet with regional organizations and groups to facilitate participation in the regional transportation planning process.

- 3. Provide an annual update of documented complaints, Title VI related activities, and progress in implementing Title VI programs to MassDOT.
- Update Title VI Mapping tools for Title VI populations for PVPC communities to include data from the most recent version of the ACS.
- 5. Sign Certification and Assurances as put out by FTA/FHWA. Include Title VI language (as referenced by FHWA) into contracts with third party consultants advising entities of Title VI obligations.
- 6. Regularly monitor the benefits and burdens of transportation projects and conduct ongoing analysis of ways to engage all groups within the region and to increase participation in the transportation planning process.
 - a) Map the location of each project and calculate the distribution of project expenditures to minority populations, people with LEP, elderly populations, and people with disabilities categories. This work will also include low-income and transit-dependent households and include populations within a one-half mile buffer of projects programmed in the TIP.
- 7. Distribute Notice of Beneficiaries to community organizations and relevant contacts as identified in the Public Participation Plan
- 8. Provide translations consistent with the region's LAP for products and public notices for the MPO to provide increased opportunities for under-served populations to be represented in the public participation process.

PRODUCTS:

- 1. Updated email contact database and revised public outreach using the "Engage Tool." January 2024.
- 2. Updates to MassDOT on EJ, Title VI and LEP activities. January 2024.
- 3. Translations consistent with the region's LAP for notices and products (as necessary).

<u>Source</u>	Budget	Est. Staff Effort
FHWA PL (80%)	\$35,000	16 weeks
MassDOT (20% match)	\$ 8,750	4 weeks
TOTAL	\$43,750	20 weeks
Direct Labor	\$19,667	
Indirect Costs	\$24,083	

Task 1.6 Environmental Justice and Justice 40 Planning

OBJECTIVE:

To advance racial equity and support for the underserved and disadvantaged communities.

EO 12898 "Federal Actions to Address Environmental Justice in Minority Populations and Low-income Populations" directs recipients of federal financial assistance to identify and address any disproportionate burdens placed on low-income and minority populations.

EO 13985 Advancing Racial Equity and Support for Underserved Communities) defines "equity" as the consistent and systematic fair, just, and impartial treatment of all individuals, including individuals who belong to underserved communities that have been denied such treatment, such as Black, Latino, and Indigenous and Native American persons, Asian Americans and Pacific Islanders and other persons of color; members of religious minorities; lesbian, gay, bisexual, transgender, and queer (LGBTQ+) persons; persons with disabilities; persons who live in rural areas; and persons otherwise adversely affected by persistent poverty or inequality. The term "underserved communities" refers to populations sharing a particular characteristic, as well as geographic communities, that have been systematically denied a full opportunity to participate in aspects of economic, social, and civic life.

EO 14008 Justice40. During his first week in office, President Joe Biden issued Executive Order 14008, The Justice40 Initiative directs 40% of the overall benefits of certain Federal investments – including investments in clean energy and energy efficiency; clean transit; affordable and sustainable housing; training and workforce development; the remediation and reduction of legacy pollution; and the development of clean water infrastructure – to flow to disadvantaged communities (DACs).

PREVIOUS WORK:

1. Updated maps of population demographics and related impacts using MassDOT's new REJ+ demographic.

PROPOSED ACTIVITIES:

- PVPC staff will test and study the use the Equitable Transportation Community Explorer to assess disadvantaged communities resulting from underinvestment in transportation, in the areas of Transportation Insecurity, Climate and Disaster Risk Burden, Environmental Burden, Health Vulnerability, and Social Vulnerability. In "the Explorer", individual indicators and datasets are combined to create a score for each component. The PVMPO will report to the JTC on the analysis complete under this task.
- 2. PVPC staff will use the public transportation planning software Remix to evaluate, better understand who has access to transit, from where, to where, and how often based on demographic, operational, ridership, and origin-destination data. This effort with allow for a comparison of travel times based on different times of travel during a day.
- 3. Work to identify ways to improve infrastructure for non-motorized travel, public transportation in underserved communities. (ongoing)
- 4. Support economic opportunities in disadvantaged communities that have been underserved, marginalized, and overburdened by pollution and underinvestment in housing and transportation.
- 5. Network with social service agencies, neighborhood groups and community organizations to enhance existing outreach.

PRODUCTS:

- 1. Remix maps based on various travel times (September 2024)
- 2. Sample test of Equitable Transportation Community Explorer (August 2024)

<u>Source</u>	Budget	Est. Staff Effort
FHWA PL (80%)	\$35,000	16 weeks
MassDOT (20% match)	\$ 8,750	4 weeks
TOTAL	\$43,750	20 weeks
Direct Labor Indirect Costs	\$19,667 \$24,083	

WORK ELEMENT 2 - TECHNICAL SUPPORT & DATA COLLECTION

This element outlines specific activities to be conducted in support of transportation planning tasks described in other UPWP elements.

Task 2.1 Traffic Counting

OBJECTIVE:

To provide accurate and efficient bicycle, pedestrian and vehicle data collection services to support MassDOT, the PVPC's 43 member communities, and planning tasks included in the FY2024 UPWP.

PREVIOUS WORK:

- 1. Regional Traffic Counting Program and database 1985 2023.
- 2. Regional Traffic Counts 2017 2021
- 3. Data collection and analysis as part of Highway Performance Monitoring System (HPMS).
- 4. Updates to MassDOT MS2 traffic count site.

PROPOSED ACTIVITIES:

- 1. Perform data collection for all transportation modes. The process to collect and report including methodology, equipment, and locations is explained in the appendix. This work includes:
 - a) Collect 48 hour Automatic Traffic Recorder (ATR) count data and HPMS data for calendar year 2024 locations as requested by MassDOT.
 - b) Collect and document vehicle classification data and speed data for the region.
 - c) Collect Turning Movement Count (TMC) data as requested by MassDOT and member communities.
 - d) Collect bicycle, pedestrian and vehicular count data to support UPWP tasks.
 - e) Update the MassDOT MS2 website and PVPC traffic count database to include all recent data collection. https://mhd.public.ms2soft.com/tcds/tsearch.asp?loc=Mhd&mod=
 - f) Update the PVPC online traffic count viewer.
- 2. Provide up to 2 free daily traffic counts per member community on request.

PRODUCTS:

- 1. Summary reports of daily traffic count information for the region. Ongoing task.
- 2. PVPC web page Average Daily Traffic counts by community. Ongoing task.
- 3. Document traffic counts for other UPWP tasks as necessary. Ongoing task.
- 4. Online traffic count viewer and download portal. Ongoing task.
- 5. Share traffic counts with respective communities. Ongoing task.

<u>Source</u>	Budget	Est. Staff Effort
FHWA PL (80%)	\$46,000	22 weeks
MassDOT (20% match)	\$11,500	<u>6 weeks</u>
TOTAL	\$57,500	28 weeks
Direct Labor Indirect Costs	\$25,849 \$31,651	

Task 2.2 Regional Travel Demand Modeling/Clean Air Planning

OBJECTIVE:

Develop and maintain a baseline travel demand model to estimate future travel demand, calculate vehicles miles traveled, forecast long range transportation needs and estimate transportation impacts on air quality. Support local and regional sustainability and livability initiatives through analysis of corridors and projects in terms of circulation impacts and greenhouse gas emission reductions.

PREVIOUS WORK:

- 1. Regional model Future Build Out scenarios for the 2024 RTP update.
- 2. 2024 RTP regional model growth scenarios.
- 3. 2020 Regional Transportation Model base year development.
- 4. 2020 Base Year Model calibration with new socio-economic data from 2020 US Census.

PROPOSED ACTIVITIES:

- 1. Update the traffic count database with current Average Daily Traffic data at community lines and external stations gathered from inhouse traffic counts and surrounding planning agencies. Coordinate the exchange of data with MassDOT, surrounding Massachusetts RPAs, and Connecticut's Capital Region Council of Governments (ongoing task).
- 2. Update information on non-exempt regional projects for inclusion in the statewide model from the Office of Transportation Planning (ongoing).
- Perform air quality conformity determinations for TIP projects to be funded under the Congestion Mitigation and Air Quality (CMAQ) program (ongoing).
- 4. Utilize the regional transportation model to assist in the development of future build out estimates, provide supporting data and estimate the effects of planned transportation improvements (ongoing).
- Continue efforts to update the existing Speed/Capacity Lookup table used in running the Regional Transportation Model macro to identify any necessary adjustments. Expand on this effort during the model calibration process.
- 6. Calibration of the Regional Transportation Model based on current assessment of traffic volume changes post pandemic (ongoing)
- 7. As new socio-economic data and future projections of Build Out years become available, update and re-run the 2020, 2030, 2040, 2050 and any potential scenarios we develop in-house for model years to obtain new estimates based on the new TAZ's and socioeconomic data obtained from 2020 US Census and most current ACS data available (December 2023).
- 8. Explore avenues for outreach and public input from Pioneer Valley Communities regarding future growth scenarios and projections (November 2023).
- 9. Follow developments of the new Massachusetts Traveler Survey by MassDOT. Prepare to review results and incorporate into future RTP updates and regional travel model developments (April 2024).

PRODUCTS:

1. Refinement and maintenance of the regional travel demand model. (ongoing)

- 2. Air quality conformity and greenhouse gas analysis in support of the TIP. (quarterly as necessary).
- 3. Analysis for products and scenarios associated with the long-range regional transportation plan update (as necessary).

<u>Source</u>	<u>Budget</u>	Est. Staff Effort
FHWA PL (80%)	\$75,000	36 weeks
MassDOT (20% match)	\$18,750	9 weeks
TOTAL	\$93,750	45 weeks
Direct Labor Indirect Costs	\$42,144 \$51,606	

Task 2.3 GIS, Mapping and Graphics

OBJECTIVE:

This on-going effort collects, maintains and creates geo-spatial data that supports the overarching performance initiatives of the BIL and the project-specific goals outlined in this UPWP. Through these activities, PVPC GIS/Graphics staff will provide planners, government partners and the public with traditional GIS mapping products intended to support the 3C planning process.

PREVIOUS WORK:

- 1. Updated online interactive ESRI map analysis tool for PVTA bus stop consolidation. Maintenance of GIS regional transit system database, maps and schedules (Ongoing Task).
- 2. Maintenance of spatial transportation data layers such as functional classification of roads, traffic counts, pavement condition, bicycle and pedestrian infrastructure, etc. (Ongoing Task)

PROPOSED ACTIVITIES:

- 1. Perform data collection as necessary using the PVPC drone. PVPC is fully licensed by the FAA for small Unmanned Aircraft System sUAS aka drone operation. PVPC follows FAA guidance and industry best practices including: pre-flight inspections, mission planning, weather monitoring, situational awareness, post-flight inspections and aircraft maintenance, as required. (As needed.)
- 2. Update Priority Development Areas (PDAs), 43D Priority Development Sites and Transformative Development Initiative Districts (TDIs) in the region. (Ongoing as needed.)
- 3. Identify and map the location of new Affordable Housing in the region. (Ongoing task.)
- 4. Pursue the use of GIS and other automated mapping and spatial analytical technologies for transportation applications. Enhance existing digital base map data and develop geographically referenced data layers for use in transit service analysis, emergency response, critical infrastructure assessment, pavement management, transportation system planning and regional performance measures. (Ongoing task.)
- 5. Work with state and federal agencies to review, correct and enhance regional GIS map coverage and related data to meet state and federal standards, support development of Homeland Security, predisaster mitigation spatial data and regional resiliency planning. (Ongoing task.)
- 6. Assimilate state and federal data and data structure (i.e., road centerline/road inventory) into the PVPC's database and analytic modeling programs. (Ongoing task.)

- 7. Improve access and use of web-based GIS data/analysis, online data and map products. (As necessary.)
- Provide support for transit planning services for the PVTA, including graphic layout, production of bus schedules, mapping, online bus stop inventory, public outreach, rider guides, public information and other vital documents. Funding has been budgeted separately for the production of schedules and graphics on behalf of the PVTA. (Ongoing task.)
- 9. Conduct outreach to regional communities to identify existing GIS layers (speed limit data, sidewalks, traffic signals, etc.) and share new data with MassDOT. (Ongoing task.)
- 10. Perform an assessment of the new 2020 boundaries for the Springfield Urbanized Area (UZA) and new Amherst/Easthampton/Northampton UZA. Review regional functional classification mileage and propose adjustments as necessary. (Summer 2024)

PRODUCTS:

- 1. Development of new and enhanced digital data layers, municipal planimetric base maps and transportation systems facility maps to support federal and state initiatives. As needed.
- 2. Expand, update and maintain the GIS website. As necessary.
- 3. Update centerline/road inventory and functionally classified roads, as necessary.
- 4. Maintenance, updates, and enhancements to ESRI online bus stop and route analysis interface. As necessary.
- 5. 2020 UZA Boundary Assessment. Summer 2024.

Source	Budget	Est. Staff Effort
FHWA PL (80%)	\$ 69,600	35 weeks
MassDOT (20% match)	\$ 17,400	9 weeks
PVTA S. 5307	<u>\$ 15,000</u>	7 weeks
TOTAL	\$102,000	51 weeks
Direct Labor	\$45,853	
Indirect Costs	\$56,147	

Task 2.4 Information Center

OBJECTIVE:

The Information Center focuses on assisting multiple partners to support the initiatives and goals of the BIL as well as regional transportation, economic development, land use, and municipal planning needs.

PREVIOUS WORK:

- 1. Updated regional and municipal level population, household, and employment projections for the RTP and regional transportation model.
- 2. Data to support updated definitions for regional EJ populations.
- 3. Developed and maintain a data downloads website available to regional planners and the public. <u>www.pioneervalleydata.org</u>
- 4. Report on Regional Hybrid and Remote Work Trends.

PROPOSED ACTIVITIES:

1. Collect and analyze data regarding current transportation, economic development, land use, and municipal planning issues. Continue to maintain and improve the Information Center's regional database to integrate transportation, demographic, economic, health, education

and municipal data. Maintain and improve data access through the PVPC website. This is an ongoing, annual task.

- 2. Maintain regional data indicators related to socioeconomics, transportation, regional performance targets, sustainability, and health to include in State of the Region database, Pioneer Valley Data website, and community and regional profiles. Maintain online data dashboard monitoring trends in key transportation indicators. This is an ongoing, annual task.
- 3. Provide support to transportation planners as they update the regional transportation model with the most up to date population and employment data and projections for future analysis. Assist with the integration of 2020 Census data as it is released. This is an ongoing, annual task.
- 4. Perform an analysis of regional housing trends to identify the burden of housing cost by community using median household income data and average home sale prices. September 2024.

PRODUCTS:

- 1. Maintain information systems of socioeconomic and disparate data. Ongoing task.
- 2. Region wide data indicators updates to be conducted in December 2023 and May-July 2024.
- 3. PVPC website updates and maintenance of online data dashboard. Ongoing task. <u>https://pioneervalleydata.org/search-by-topic/</u>
- 4. Regional Housing Trends Analysis. September 2024.

<u>Source</u>	<u>Budget</u>	Est. Staff Effort
FHWA PL (80%)	\$33,600	17 weeks
MassDOT (20% match)	<u>\$ 8,400</u>	<u>4 weeks</u>
TOTAL	\$42,000	21 weeks
Direct Labor Indirect Costs	\$18,881 \$23,119	

Task 2.5 Regional Pavement Management System - Data Collection

OBJECTIVE:

Develop and maintain an updated pavement distress database for the Pioneer Valley Regional Pavement Management System (PMS) on all federal aid eligible roadways. PVPC staff collects pavement distress data on a 5-year rotating cycle based on federal aid eligible roadway mileage. The proposed four year pavement data collection plan is shown in the proposed regional data collection by community map. This is an ongoing task.

PREVIOUS WORK:

- 1. Collection of roadway pavement distress data, roadway geometry and overall condition index (OCI) for all federal aid eligible roadways in the PVPC region.
- 2. Completed roadway pavement distress data collection in Springfield and Wilbraham.

PROPOSED ACTIVITIES:

 Collect roadway pavement distress data on all federal aid roadways in Agawam, Blandford, East Longmeadow, Granville, Longmeadow, Montgomery, Russell, Southampton, Southwick, Tolland, Westfield, West Springfield in FFY2024. The process to collect and analyze pavement distress data including methodology, and software is explained in the appendix.

- 2. Collect and verify additional roadway information such as posted speed, shoulder width, functional class, curb reveal, area zoning, width, segment length, and special route designations. As necessary.
- Collect roadway pavement distress and condition information for proposed transportation improvement projects in the region to continue to assist in the regional project evaluation process. As necessary.
- 4. Perform limited existing sidewalk inventory and data collection for interested communities on request.
- 5. Continue to conduct quality control checks of pavement inventory and condition data. As necessary.
- 6. Coordinate pavement data collection with MassDOT and other RPAs. As necessary.

PRODUCTS:

- 1. Pioneer Valley regional PMS Database. Ongoing task.
- 2. Region existing Overall Condition Index (OCI) Maps. Ongoing task.
- 3. Community existing OCI Maps. Ongoing task.

<u>Source</u>	<u>Budget</u>	Est. Staff Effort
FHWA PL (80%)	\$46,000	22 weeks
MassDOT (20% match)	<u>\$11,500</u>	<u>5 weeks</u>
TOTAL	\$57,500	27 weeks
Direct Labor Indirect Costs	\$25,849 \$31,651	

WORK ELEMENT 3 - REGIONAL TRANSPORTATION PLANNING

This work element provides transportation planning that directly supports the development of projects included in the Regional Transportation Plan (RTP) or the development of RTPs.

Task 3.1 Regional Bicycle, Pedestrian and Complete Streets Planning

OBJECTIVE:

Provide support for local and regional efforts to adopt and implement a "Complete Streets" approach to create neighborhoods, village centers and city streets that safely accommodate all modes of transportation. To implement the goals and objectives of the Massachusetts Bicycle Plan, Massachusetts Pedestrian Plan, Massachusetts Safe Routes to School Program and Regional Transportation Plan to promote healthy transportation options such as walking and bicycling.

PREVIOUS WORK:

- 1. Work with the JTC's Bicycle, Pedestrian, and Complete Streets subcommittee to begin identifying an on-road regional network of bicycle facilities.
- 2. Completed a pedestrian safety study along Main and State Streets in the Town of Monson
- 3. User counts for the new Easthampton Mt. Tom Trail and traffic volume counts on shared-use-paths and on-road bicycle lanes.
- 4. Bay State Bike Month coordination, event poster, and annual report.
- 5. Updated bike lane data layers for MassDOT.
- 6. PVPC website for information on the region's shared-use-paths.

PROPOSED ACTIVITIES:

- A multi-year effort related to the passage of the Vulnerable Road Users Law, requiring drivers to provide a "safe passing distance "of at least 4 feet when passing vulnerable road users. PVPC staff will begin work with the Bike Ped Complete Streets Subcommittee to identify a methodology to inventory existing "share-the-road" sign locations and reach out to member communities across the region to identify opportunities to replace signs with the new approved sign based on MassDOT recommendations. Ongoing multi-year task.
- 2. Work with MassDOT and the JTC's Bicycle, Pedestrian, and Complete Streets subcommittee to identify four bicycle and pedestrian count locations in FY 2024. Ongoing task.
- 3. Continue task started in the FY 2023 UPWP to work with the JTC's Bicycle, Pedestrian, and Complete Streets subcommittee to identify an on-road and off-road regional network of bicycle facilities. In 2023 we began the work of creating an inventory and reviewed methodologies for prioritizing and linking projects within a network. September 2024.
- 4. Assist local communities in efforts related to Complete Streets policy initiatives, projects, and the development of Prioritization Plans. Ongoing task.
- 5. Participate in the Massachusetts Statewide Bicycle Advisory Board. Ongoing task.
- 6. Work with member municipalities, MassBike and MassDOT to facilitate Bay State Bike Month. This work includes promotion through a variety of media platforms and close collaboration with municipal officials and community-based organizations, to assure publicity and broad promotion of planned activities.

7. Provide technical assistance to ValleyBike communities. As necessary.

PRODUCTS:

- 1. JTC Bicycle, Pedestrian, and Complete Streets subcommittee meeting minutes and notices. Monthly
- 2. Bicycle and pedestrian volume counts. Ongoing.
- 3. Draft Pioneer Valley On-Road Bike Network Map. September 2024.
- 4. Bay State Bike Month event poster and annual report. Summer 2024.
- 5. "Share-the-road" sign inventory. September 2025.
- 6. ValleyBike assistance. As necessary.

<u>Source</u>	Budget	Est. Staff Effort
FHWA PL (80%)	\$65,000	31 weeks
MassDOT (20% match)	<u>\$16,250</u>	<u>7 weeks</u>
TOTAL	\$81,250	38 weeks
Direct Labor Indirect Costs	\$36,525 \$44,725	

Task 3.2 Regional Bicycle and Pedestrian Safety Assistance

OBJECTIVE:

In response to increases in non-motorist fatalities and serious injuries in the region, PVPC will utilize the MassDOT Impact data and work in cooperation with the Bicycle, Pedestrian and Complete Streets Subcommittee to identify prime locations for in-depth analyses to improve non-motorist safety. The number of locations and scope of the study will be developed with the committee's input and modified based on proposals made by regional stakeholders.

PREVIOUS WORK:

1. Regional Safety Compass.

PROPOSED ACTIVITIES:

- Review all completed audits completed by Walk Massachusetts. Develop a map of all locations. Incorporate the walk audit locations into the PVPC Interactive Crash Data Map. Estimated completion: December 2023.
- Utilize the MassDOT IMPACT Crash Portal to update information on bicycle and pedestrian crash trends through the 2023 calendar year. Update the analysis of risk factors for bicycle and pedestrian crashes using the IMPACT Network Based Screening Tool. Estimate Completion date: End of January 2024.
- 3. Work with the Bicycle, Pedestrian and Complete Streets Subcommittee to identify locations that could benefit from further study. Meet with local staff to gage interest participation in a more indepth safety analysis. Estimated Completion date: end of February 2024.
- 4. Work with the JTC at their March 2024 meeting to finalize and prioritize the selected locations for study.
- 5. Develop a data collection plan for the identified locations for review and comment by the JTC and Bicycle, Pedestrian and Complete Streets Subcommittee. Estimated Completion date: April, 2024 JTC meeting.
- 6. Perform data collection for all identified locations. April July 2024

- 7. Draft Report for JTC and MPO. August 2024
- 8. Final Report for JTC and MPO. September 2024

PRODUCTS:

- 1. Pioneer Valley Walk Audit Map. December 2023
- 2. 2023 Crash Data Analysis. January 2024
- 3. Draft Report for JTC and MPO. August 2024
- 4. Final Report for JTC and MPO. September 2024

<u>Source</u>	Budget	Est. Staff Effort
FHWA PL (80%)	\$32,000	15 weeks
MassDOT (20% match)	\$ 8,000	4 weeks
TOTAL	\$40,000	19 weeks
Direct Labor	\$17,982	
Indirect Costs	\$22,018	

Task 3.3Regional Freight Planning

OBJECTIVE:

Coordinate with public and private partners to plan for the efficient movement of freight. Freight modes covered under this task include rail, truck, and air (when applicable). This task incorporates the freight planning requirements of the BIL and recommendations specific to the Pioneer Valley MPO included in the Massachusetts State Freight Plan and Pioneer Valley Regional Freight Transportation Plan.

PREVIOUS WORK

- 1. Massachusetts State Freight Plan Working Group.
- 2. Pioneer Valley Regional Freight Transportation Plan.
- 3. Holyoke Underpass Safety Study

PROPOSED ACTIVITIES:

- Work with the JTC, public and private sectors to identify regional freight bottlenecks on NHS corridors in the region. Using the latest NPMRDS data set staff will review the Truck Travel Time Reliability (TTTR), collect other site specific data and update the regional NHS freight bottlenecks. September 2024.
- 2. Continue to work with MassDOT and private entities to identify any adverse impacts to freight movement resulting from existing and proposed passenger rail service. Ongoing task.
- 3. Participate in FHWA web conferences, and other related workshops and conferences regarding new freight requirements included in the BIL. As necessary.
- Perform a Complete Streets assessment along Union Street in West Springfield. Collect data to identify recommendations to balance the need to deliver goods to the CSX railyard and local businesses with the needs of other users of Union Street.

PRODUCTS:

- 1. Union Street Complete Streets Assessment, Summer 2024.
- 2. Freight Bottleneck Updates, September 2024.

<u>Source</u>	Budget	Est. Staff Effort
FHWA PL (80%)	\$25,000	12 weeks
MassDOT (20% match)	\$ 6,250	<u>3 weeks</u>
TOTAL	\$31,250	15 weeks
Direct Labor Indirect Costs	\$14,048 \$17,202	

Task 3.4 Regional Congestion Management Process

OBJECTIVE:

Under this task staff will use Conveyal and RITIS Probe Data Analytics Suite to perform our CMP related activities. Staff will advance transportation studies to verify and develop appropriate recommendations to mitigate areas of congestion. Staff will verify congestion causes at top congested locations.

PREVIOUS WORK:

- 1. Congestion Summary Reports at Congested locations.
- 2. Regional CMP Corridors Update.
- 3. Updates to top congested corridors and regional bottlenecks lists.
- 4. Regional Park and Ride Lot data collection.

PROPOSED ACTIVITIES:

- 1. Update the Regional Corridor Congestion Ranking based on RITIS data. Ongoing task.
 - a) Use Conveyal, ESRI GIS, PowerBI, and the RITIS platform to process data to support ongoing congestion activities.
 - b) Update Monthly congestion "dashboard" for the region. This dashboard will be web-browser based.
- 2. Identify no more than 5 locations to perform congestion analysis, the locations will be chosen based on CMP ranking– August 2024.
- Collect data at existing park and ride facilities and truck rest stops in the region. Coordinate all park and ride lot data with MassDOT. Ongoing task
- 4. Work with communities to incorporate the ITS technology as appropriate into regional transportation improvement projects. Ongoing task.
- Identify locations with a high percentage of unclassified congestion (RTIS Congestion Causes). Perform analysis to identify congestion causes. Summer 2024.

PRODUCTS:

- 1. Regional Corridor Congestion Ranking based on Performance Measure Matrix. Ongoing.
- 2. Updated Congestion Dashboard with monthly analysis. Ongoing
- 3. Monthly Park and Ride Occupancy analysis
- 4. Congestion Analysis (up to 5 locations). August 2024.
- 5. Congestion cause analysis Summer 2024

<u>Source</u>	<u>Budget</u>	Est. Staff Effort
FHWA PL (80%)	\$ 70,000	33 weeks
MassDOT (20% match)	\$ 17,500	8 weeks
TOTAL	\$87,500	41 weeks
Direct Labor Indirect Costs	\$ 39,335 \$ 48,165	

Task 3.5 Regional Pavement Management System - Project Development

OBJECTIVE:

To maintain a regional Pavement Management System on all federal aid eligible roadways and prioritize regional pavement improvement projects. This task analyzes the data collected as part of Task 2.5. This is an ongoing task.

PREVIOUS WORK:

- 1. Regional PMS report for the Pioneer Valley Region.
- 2. Community project priority listing.
- 3. Roadway improvement backlog of projects.

PROPOSED ACTIVITIES:

- 1. Analysis of the newly collected pavement distress data for the region's communities' federal-aid roadways in order to calculate OCI ratings, benefit/cost ratio listings, and develop a backlog of recommended improvement projects. Ongoing task.
- 2. Perform various budget scenario analyses including the calculation of backlog of repairs for the region's federal-aid roadways. As necessary.

PRODUCTS:

- 1. Pavement OCI maps on each community's surveyed federal aid eligible roadways. As necessary.
- 2. Online OCI maps for federal aid eligible roadways. Summer 2024.
- Community specific pavement information such as recommended repair strategies and benefit/cost ratio listing and backlog of repairs. As necessary.

Source	Budget	Est. Staff Effort
FHWA PL (80%)	\$65,000	31 weeks
MassDOT (20% match)	<u>\$16,250</u>	7 weeks
TOTAL	\$81,250	38 weeks
Direct Labor	\$36,525	
Indirect Costs	\$44,725	

Task 3.6 Regional Performance Measures Assessment

OBJECTIVE:

This task supports federal planning requirements to integrate performance-based planning into the regional transportation planning process. New performance measures and targets will be developed in consultation with MassDOT and the Pioneer Valley MPO based on statewide performance measures.

PREVIOUS WORK:

1. Regional Performance Target Adoption.

- 1. Analyze and track data collected as part of the UPWP to identify the progress in meeting regional performance measures. Coordinate with CTDOT and CRCOG as necessary. Ongoing task.
- 2. Work with MassDOT, PVTA, and surrounding regions to coordinate data collection and share analysis methods. Ongoing task.
- 3. Participate as part of MassDOT's Performance Management Subcommittee. Ongoing task.
- 4. Provide data and analysis as necessary to assist in scoring TEC forms submitted for TIP projects. February 2024.

5. Develop updates to regional performance measures and the TEC scoring process as necessary to coincide with statewide performance measures and BIL requirements. Ongoing task.

PRODUCTS:

- 1. Regional Performance Measures reporting and updates. Ongoing task.
- 2. PM1 Target Updates. February 2024.

<u>Source</u>	<u>Budget</u>	Est. Staff Effort
FHWA PL (80%)	\$15,000	7 weeks
MassDOT (20% match)	<u>\$ 3,750</u>	<u>2 weeks</u>
TOTAL	\$18,750	9 weeks
Direct Labor Indirect Costs	\$ 8,429 \$10,321	

Task 3.7 Regional Safety and Planning Studies

OBJECTIVE:

To utilize transportation safety data in assisting local communities in the region in judicious utilization of resources towards improving traffic operations in the region. Continue in depth analysis of datasets and trends obtained from MassDOT IMPACT site as well as local traffic safety data and other relevant information to advance recommendations that are consistent with the Massachusetts Strategic Highway Safety Plan, thereby advance transportation planning tasks programmed to meet regional safety performance targets.

PREVIOUS WORK:

- 1. St. James Avenue at Worthington Street Safety Study
- 2. Mill and Cooper Street Safety Study, Agawam
- 3. Draft Roosevelt Avenue with Roosevelt Terrace Safety Study, Springfield

- 1. Finalize the Roosevelt Avenue and Roosevelt Terrace Intersection Safety Study for the City of Springfield. (Data Collection completed as a part of UPWP 2023).
- 2. Finalize the report on traffic operations and safety for the intersection of Roosevelt Avenue with Roosevelt Terrace in the City of Springfield started in FFY 2023. To date all data collection and analysis has been completed and a draft report has been completed for review by the City of Springfield. November 2023.
- 3. Work in cooperation with the BayState Trauma Center to identify opportunities for data sharing and collaboration. Develop planning tasks for spreading education and awareness regarding traffic safety practices amongst all users, especially non-motorists. Ongoing task.
- 4. In cooperation with the JTC, select up to 3 locations based on either the non-motorist crash analyses results or based on input from the BayState Trauma Center for a detailed Safety Study. PVPC will perform data collection and analyses of crash history, traffic data, and other existing conditions to draft short- and long-term recommendations to improve transportation safety at that location. September 2023.
- 5. Participate in MassDOT's Roadway Safety Audits and provide regional perspective and input. Ongoing task

- 6. Work in cooperation with MassDOT to promote and advance the goals and objectives of the Massachusetts Strategic Highway Safety Plan. Ongoing task.
- 7. Continue to use the MassDOT IMPACT Safety Analysis Tools to identify crash trends and identify potential areas for high-risk crashes in the region. Ongoing task.
- 8. Perform safety, traffic calming, and truck exclusion route studies as requested by member communities. As necessary.
- 9. Update the Regional Transportation Safety Interactive Map (<u>link to</u> <u>current map</u>) to include the latest walk audits, roadway safety audits and safety studies completed in the region. September 2024.

PRODUCTS:

- 1. Final Roosevelt Avenue with Roosevelt Terrace Safety Study, Springfield, MA. November 2023.
- 2. Non-motorist Safety Study Report/s. September 2024.
- 3. Regional Transportation Safety Interactive Map Update. September 2024.
- 4. Summary of crash experience. As necessary.

<u>Source</u>	<u>Budget</u>	Est. Staff Effort
FHWA PL (80%)	\$110,000	52 weeks
MassDOT (20% match)	\$ 27,500	13 weeks
TOTAL	\$137,500	65 weeks
Direct Labor Indirect Costs	\$ 61,812 \$ 75,688	

Task 3.8 Transit System Surveys and Route Implementation

OBJECTIVE:

To work closely with PVTA to survey, monitor, and evaluate the quality of fixed route and paratransit services with respect to customer satisfaction, operational performance, and compliance with all Federal requirements including ADA and Title VI regulations.

PREVIOUS WORK:

- 1. Fixed route Mystery Rider onboard service quality observations and reports.
- 2. Paratransit Mystery Rider onboard ADA van service quality field observations and reports.
- 3. Customer surveys and engagement
- 4. Survey of Springfield residents for bus stop consolidation project.
- 5. Production of bus stop signs.

- 1. Work in cooperation with the PVTA to develop a fixed route onboard surveys to identify current trends and route performance. Review the regional Language Access Plan to develop outreach and surveys in languages specific to the survey area. Develop a summary report of survey results. Summer 2024.
- 2. Fixed route Mystery Rider onboard service quality observations, including ADA and Title VI compliance. Ongoing task.
- 3. Route specific analysis based on performance measures to determine any required increase or reduction in service. As necessary.
- 4. Continue to produce and install maps and signage at transit facilities and on vehicles as requested. Ongoing task.

5. Provide assistance to the PVTA with update to their TAM and PTASP. As necessary

PRODUCTS:

- 1. Onboard rider survey data and report. Summer 2024.
- 2. Fixed route Mystery Rider quarterly reports.
- 3. Route performance analysis as required.
- 4. TAM and PTASP assistance. As necessary.
- 5. Other technical assistance for surveys and route implementation. As requested.

Source	Budget	Est. Staff Effort
FHWA PL (80%)	\$155,000	74 weeks
MassDOT (20% match)	\$ 38,750	18 weeks
PVTA S. 5307	<u>\$128,750</u>	65 weeks
TOTAL	\$322,500	157 weeks
Direct Labor	\$144,976	
Indirect Costs	\$177,524	

Task 3.9 Regional Transit Planning

OBJECTIVE:

To provide transit planning services to the Pioneer Valley Transit Authority (PVTA), the Pioneer Valley Metropolitan Planning Organization (PVMPO), and the member communities of these agencies. Types of services include technical assistance and analysis for transit planning, operations and capital programs; general organizational and technical assistance; assistance with regulatory compliance; and support and facilitation of public and agency participation.

PREVIOUS WORK:

- 1. Produced PVTA's printed fixed route bus schedules, system map, and related products; updated bus operator field guides; managed vendors for printed products.
- 2. Provided analysis of operational data from PVTA's ITS systems including as requested.
- 3. Supported PVTA Advisory Board and subcommittee activities as requested.
- 4. Assisted PVTA with the preparation of two Federal grants (HOPE, AIM) that were both funded in FFY 2021.
- 5. Performed public engagement and facilitated public hearings for proposed service and fare changes.
- 6. Produced fare impact study.
- 7. Produced Title VI service equity analyses for proposed service changes; assisted with preparation of fare equity analysis.
- 8. Continued support for regional bus stop consolidation.

- Continue to provide general support to PVTA operations and planning for fixed route services and facilities, including: service evaluation and optimization; compliance with ADA regulations, Title VI and environmental justice policies, and other applicable policies, laws, and regulations; updating and maintenance of vital documents; and other tasks as assigned. Ongoing task.
- 2. Continue to update and produce PVTA's fixed route printed bus schedules, on-line and virtual schedules, bus operator field guides, and related products; and continue to manage print vendors for these products. Ongoing task.

- 3. Continue to assist PVTA staff with transit grant preparation and submission as applicable. Ongoing task.
- 4. Continue to attend and participate in relevant public, municipal, regional, and state agency meetings. Ongoing task.
- 5. Continue to provide analysis of data from PVTA's information systems as requested. Ongoing task.
- 6. Continue to provide support for meetings of the PVTA Advisory Board and its subcommittees. Ongoing task.
- 7. Continue to support PVTA Bus Rider Forums and other customer outreach. Ongoing task.
- 8. Continue to conduct and enhance outreach to transit customers with limited English proficiency, including research on best practices, such as partnering with ESL programs, and assure compliance with requirements of Title VI for PVTA and PVMPO. Ongoing task.
- 9. Support ongoing implementation of the PVTA public participation plan and language access plan. Ongoing task.
- 10. Continue to provide support for new transit technologies and services, including bus rapid transit, microtransit, TNC coordination, Mobility as a Service, and mobile/electronic fare collection. Ongoing task.
- 11. Continue to advance the use and incorporation of GIS, GPS, and online mapping technologies to support PVTA transit route and facilities planning, public engagement, and regulatory compliance. Ongoing task.
- 12. Continue to support PVTA bus stop consolidation planning. Ongoing task.
- 13. Continue to provide coordination among PVTA, PVMPO, PVPC staff, and MassDOT for proactive communication and the programming of transit items in the TIP. Ongoing task.
- 14. Continue to coordinate and participate in transit planning activities of the PVMPO region among PVTA, MassDOT, Franklin Regional Transit Authority, Connecticut Department of Transportation, Capital Regional Council of Governments, Amtrak, intercity bus carriers and other transit service providers, and other stakeholders to enhance inter-regional transit services. Ongoing task.

- 1. PVTA fixed route printed schedules and related digital materials for web posting. As needed.
- 2. PVTA field operators guide updates. As needed.
- 3. PVTA Title VI Updates, Public Participation Plan Updates, Safety Plan and any additional FTA required document updates. As needed.
- 4. PVTA Transit TIP 2025-2029. May 2024.
- 5. Brochures, public notices, posters, maps, website services, and other print and digital materials. As requested. <u>http://www.pvta.com/</u>
- 6. Updates and translation of "vital documents" in print and electronic formats for LEP persons. Ongoing.
- 7. Reports, plans, and other documents. Ongoing.

Source	Budget	Est. Staff Effort
FHWA PL (80%)	\$155,870	74 weeks
MassDOT (20% match)	\$ 38,967	18 weeks
PVTA S. 5307	\$150,000	75 weeks
TOTAL	\$344,837	167 weeks
Direct Labor	\$155,018	
Indirect Costs	\$189,819	

Task 3.10Paratransit Planning Assistance

OBJECTIVE:

To provide planning and technical assistance to support the paratransit services for people with disabilities and seniors that are provided by PVTA in fulfillment of the requirements of USDOT Section 504 regulations and other planning requirements under the Americans with Disabilities Act and the policies of the PVTA Advisory Board, as well as similar transportation services provided by municipal councils on aging, human service agencies, health care providers, nonprofits, and other entities in the PVMPO region.

PREVIOUS WORK:

- 1. Provided general paratransit planning assistance to PVTA as requested, including public participation activities, operational analyses of policies and services.
- 2. Provided support to the Paratransit Subcommittee of the PVTA Advisory Board as requested.
- 3. Provided a staff representative to serve on the PVTA Paratransit Appeals Committee. Prepared draft letters of eligibility determinations on behalf of the committee.
- 4. Coordinated and provided technical assistance to agencies seeking funding for transit service.

PROPOSED ACTIVITIES:

- Continue to provide general paratransit planning assistance to PVTA, including public participation activities, analyses of policies and services, regulatory compliance, and updating and maintenance of vital documents. Ongoing task.
- Continue to support the work of the Paratransit Subcommittee of the PVTA Advisory Board, provide a staff member to serve on the PVTA Paratransit Appeals Committee and draft decision letters. Ongoing task.
- 3. Continue to support meetings of PVTA paratransit van riders who use the ADA Service and the Senior (Dial-a-Ride) Service.
- 4. Continue to participate in meetings and activities of regional paratransit planning groups as requested.
- 5. Continue to provide technical and administrative support to the MPO's Joint Transportation Committee (JTC) regarding mobility issues and concerns of the region's elderly and disabled residents.
- 6. Continue to coordinate and provide technical assistance to agencies seeking capital grants under FTA Section 5311 Rural Transit Assistance Program.
- 7. Perform paratransit surveys and studies requested by PVTA and PVMPO municipalities.
- 8. Continue to support communities seeking funds from the state Human Service Transportation (HST) program.
- Continue to work with the PVTA, FRTA, and Regional Coordinating Councils (RCC) to update the Coordinated Public Transit – Human Services Transportation Plan (CPT-HST) for the region as necessary. The CPT-HST will identify needs and gaps in human transportation services for seniors and individuals with disabilities.

- 1. Data and analysis to support ADA and senior van service paratransit planning. As needed.
- 2. Materials for paratransit performance measure reports for PVTA paratransit services. As needed.

- 3. Facilitation and documentation of meetings of PVTA ADA van riders and Senior Service riders. As meetings occur.
- 4. CPT-HST Plan update. September 2024. (As necessary)
- 5. Reports and presentations to PVTA, JTC and PVMPO member municipalities. As requested.
- 6. Assistance with PVTA monthly paratransit performance measures. As requested.
- 7. Letters of support and technical exhibits for HST grant applications. As requested.
- 8. Appeal Decision letters regarding approval or denial of request of eligibility for service as determined by the Paratransit Appeals Committee members. As needed.

Source	Budget	Est. Staff Effort
FHWA PL (80%)	\$17,500	8 weeks
MassDOT (20% match)	\$ 4,375	2 weeks
PVTA S. 5307	<u>\$16,250</u>	8 weeks
TOTAL	\$38,125	18 weeks
Direct Labor	\$17,139	
Indirect Costs	\$20,986	

Task 3.11Climate Change Implementation

OBJECTIVE:

To respond to the urgencies of climate change by reducing greenhouse gas emissions from transportation in compliance with the national greenhouse gas reduction goals and the Massachusetts Global Warming Solutions Act (GWSA). To assist Pioneer Valley communities in implementing climate resiliency strategies.

PREVIOUS WORK:

- 1. Provided technical assistance to Pioneer Valley communities on Green Communities designations and climate action policies.
- 2. Completed initial research on an inventory and vulnerability assessment of critical Pioneer Valley infrastructure.

PROPOSED ACTIVITIES:

- 1. Continue to host Pioneer Valley Clean Energy Climate Action working group meetings and update the status/goals of the regional plan.
- 2. Provide technical assistance to regional communities to advance strategies and projects that address climate change. As requested.
- 3. Update the regional inventory of electric vehicle charging stations. Summer 2024.
- 4. Work with the Healthy Air Network to identify regional partners for new air monitoring sites. As necessary.

- 1. Local assistance technical memos and reports. As necessary.
- 2. Regional Electric Vehicle Charging Station Inventory. Summer 2024.
- 3. Four meetings of the Pioneer Valley Clean Energy Climate Action committee. Ongoing quarterly task.

<u>Source</u>	<u>Budget</u>	Est. Staff Effort
FHWA PL (80%)	\$14,000	6 weeks
MassDOT (20% match)	<u>\$ 3,500</u>	<u>2 weeks</u>
TOTAL	\$17,500	8 weeks
Direct Labor Indirect Costs	\$ 7,867 \$ 9,633	

Task 3.12 Green Streets and Infrastructure

OBJECTIVE:

To promote the development of green streets and green infrastructure, in order to reduce stormwater and other environmental impacts of streets, roads, and municipal infrastructure.

PREVIOUS WORK:

- 1. Developed green infrastructure/green streets conceptual plan for Day Brook watershed in Holyoke.
- 2. Designed green infrastructure retrofit mapping methodology and tool and piloted in City of Springfield.

PROPOSED ACTIVITIES:

- Continue to update regional Green Infrastructure Toolkit, identify and fill gaps where needed. Ongoing task. http://www.pvpc.org/content/green-infrastructure-toolkit
- 2. Evaluate green infrastructure and sustainability elements of proposed projects using the Transportation Project Evaluation Criteria (TEC). As necessary.
- 3. Develop a technical memo for use in the TEC on preferred best management practices for green infrastructure devices included in projects funded in the TIP. December 2023.
- 4. Provide technical assistance to regional communities to advance and implement green infrastructure in local and regional transportation improvements. As requested.

- 1. Updated Green Infrastructure Toolkit elements. Ongoing task.
- 2. Implementation of green streets projects in coordination with local communities. Ongoing task.
- 3. TEC memo on preferred Green Infrastructure BMP. December 2023.
- 4. Local assistance technical memos and reports. As necessary.

Source	Budget	Est. Staff Effort
FHWA PL (80%)	\$10,000	5 weeks
MassDOT (20% match)	<u>\$ 2,500</u>	<u>1 week</u>
TOTAL	\$12,500	6 weeks
Direct Labor	\$ 5,619	
Indirect Costs	\$ 6,881	

WORK ELEMENT 4 - ONGOING TRANSPORTATION PLANNING

This element outlines specific activities to be conducted in support of Transportation Planning tasks described in other UPWP elements.

Task 4.1 Implementing Our Next Future

OBJECTIVE:

Work with local communities to implement the "Our Next Future" Plan for sustainability and smart growth in the Pioneer Valley" region. To promote compact, efficient urban growth centered in existing urban and town centers served by existing transportation and other public infrastructure and services. Discourage urban sprawl, inefficient land use, and development in environmentally sensitive areas while striving to reduce auto trips and promote transit, walking, biking and car-pooling.

PREVIOUS WORK:

- 1. Valley Development Council meetings.
- 2. City of Holyoke model TOD overlay zoning regulations.
- 3. Regional Housing Plan Advisory Committee meetings.
- 4. 2021 Housing Survey

PROPOSED ACTIVITIES:

- 1. Continue to provide staff support to the Valley Development Council, which provides input from community officials and the development community in implementing Valley Vision. Ongoing task.
- Continue to provide staff support to the Housing Plan Advisory Committee to advance strategies for transit-oriented and community center mixed use housing development, and other priorities. Ongoing task.
- Coordinate the update of proposed new development projects with regional communities for inclusion in the MassBuilds database. Ongoing task.
- 4. Advance a Regional Housing Coordination and Production Plan consistent with IIJA/BIL requirements. Staff will examine regional availability of housing, both market rate and affordable, identifying and integrating best practices in land use and transportation identified in other regional plans such as Valley Vision and the Regional Transportation Plan. September 2024.
- Provide technical assistance to communities on new local zoning bylaws, land use regulations, and policies in the following key areas:

 a) commercial development standards
 - a) traditional neighborhood developments/mixed use village centers
 - b) transit oriented development bylaws
 - c) inclusionary housing bylaws
 - d) local strategies to address global climate change and reduce greenhouse gas emissions
 - e) downtown revitalization strategies including market-rate housing.
- 6. Continue to update regional Land Use and Housing Sustainability Toolkit, identify and fill gaps. As necessary. <u>http://www.pvpc.org/content/smart-growth-toolkit</u>

- 1. Coordination of quarterly meetings of the Valley Development Council and related products. Quarterly.
- 2. Coordination of quarterly meetings of Housing Plan Advisory Committee. Quarterly.

- 3. Summary of assistance provided to communities to implement strategies from Our Next Future, and copies of adopted bylaws/ordinances. As necessary.
- 4. MassBuilds community coordination and updates. As necessary.
- 5. Regional Housing Coordination and Production Plan. September 2024.
- 6. Updated Land Use and Housing Toolkit elements. As necessary.

<u>Source</u>	Budget	Est. Staff Effort
FHWA PL (80%)	\$28,000	13 weeks
MassDOT (20% match)	\$7,000	<u>3 weeks</u>
TOTAL	\$35,000	16 weeks
Direct Labor Indirect Costs	\$15,734 \$19,266	

Task 4.2Scenic Byways Support

OBJECTIVE:

The objective of this task is to prioritize and advance projects in conjunction with communities along the Connecticut River Byway, Jacob's Ladder Trail Byway and the Route 112 Byway and to provide planning services and technical assistance.

PREVIOUS WORK

- 1. Implemented an intergovernmental compact for land protection along the Connecticut River Scenic Byway.
- 2. Highlands Footpath Action Plan.

PROPOSED ACTIVITIES:

 Continue to work with advisory groups to advance trail related projects located in Byway areas, including the New England National Scenic Trail, Highlands Footpath and the exploration of new mountain biking trails/destinations. Provide meeting notices, materials, staff support and website updates. As necessary.

- 1. Advisory Committee meetings and activities. As necessary.
- 2. Technical assistance to communities in defining tourism and other byway projects and scopes of work for scenic byway priorities implementation funding. As necessary.

<u>Source</u>	<u>Budget</u>	Est. Staff Effort
FHWA PL (80%)	\$4,000	2 weeks
MassDOT (20% match)	\$1,000	<u>0.5 week</u>
TOTAL	\$5,000	2.5 weeks
Direct Labor Indirect Costs	\$2,248 \$2.752	

Task 4.3 Local Technical Assistance

OBJECTIVE:

Assist PVPC communities and organizations through short term technical transportation support as requested by the chief locally elected official. To review transportation related impact reports, traffic studies, and environmental notification forms. This is an ongoing task.

PREVIOUS WORK:

- 1. Data collection activities at the request of local communities.
- 2. Reviews of all MEPA documents filed in the Pioneer Valley Region.

PROPOSED ACTIVITIES:

- Provide Local Technical Assistance (LTA) to communities on an as requested basis. Typical activities may include data collection, operational analysis, and small scale studies that can be completed in 2 -3 days of staff time. Community requests are considered on a case by case basis and preference is given to communities that have not recently received assistance.
- 2. Review and comment on all Environmental Notification Forms and Environmental Impact Reports as part of the MEPA process. Attend project scoping sessions for significant projects in the region as part of the MEPA process. Review all documents prepared under federal environmental laws and regulations. As necessary.
- 3. Work with local communities to advance the recommendations of previously completed planning studies to the project development stage. As requested.
- 4. Assist member communities in the preparation of MassDOT Project Need Forms and Project Initiation Forms. As requested.

- 1. Reports documenting the findings and recommendations of all LTAs. As necessary.
- 2. Recommendations and comments as appropriate for the review of MEPA documents. As necessary.

<u>Source</u>	<u>Budget</u>	Est. Staff Effort
FHWA PL (80%)	\$20,000	10 weeks
MassDOT (20% match)	<u>\$ 5,000</u>	2 weeks
TOTAL	\$25,000	12 weeks
Direct Labor Indirect Costs	\$11,238 \$13,762	

ADDITIONAL PLANNING PROJECTS

This section outlines activities for which funding has not yet been secured. These proposed tasks are provided for information purposes only. An amendment to the UPWP will be completed to reflect any contracts secured for these proposed tasks.

Local Pavement Management Program

OBJECTIVE:

To promote and update pavement management services for member communities by conducting road condition, budget, and plan analyses on a contract basis for the accepted paved locally maintained roadway system.

PREVIOUS WORK:

1. Local Pavement Management Data Collection and studies for Monson and Ludlow.

PROPOSED ACTIVITIES:

- 1. Follow up with the local communities on requests for Pavement Management System assistance. The process to collect and analyze pavement distress data including methodology and software is explained in the appendix.
- 2. Meet with local officials and staff from the selected communities to explain the program and to coordinate activities.
- 3. Conduct training sessions to educate local DPW and Highway Department staff on the identification of pavement distresses as well as sidewalk distress and data recording techniques.
- 4. Assist communities in the development of new roadway improvement projects based on their annual maintenance budget.
- 5. Ensure that any new roadway is officially accounted for by Collecting GPS coordinate information to assist in Mapping.

- 1. OCI Updates for specific roadways in communities with an existing Pavement Management Program. As requested.
- 2. Draft study for two PVPC Communities. As requested.
- 3. Updates for existing municipal pavement management plans, as requested.

Source	<u>Budget</u>	Est. Staff Effort
Estimated Local Funds	<u>\$25,000</u>	<u>12 weeks</u>
TOTAL	\$25,000	12 weeks
Direct Labor Indirect Costs	\$11,238 \$13,762	

ESTIMATED COMPLETION SCHEDULE OF PLANNING ACTIVITIES - FFY 2024 UPWP

Task	Product	Anticipated Completion	Public Engagement
1.1	Invoices	Monthly through FFY24	
1.1	MPO Meeting Minutes	Monthly through FFY24	
1.2	FY2024 UPWP	May-24	March/April 2024
1.3	Press Releases and Public Participation Notices	As necessary through FFY24	As necessary
1.4	FY2025 - 2029 TIP	May-24	Feb-24
1.4	TEC Project Evaluation	Mar-24	Feb-24
1.4	TIP Amendments	As necessary through FFY24	
1.5	Updates to Title Vi Activities	As necessary through FFY24	
1.5	Updated Contact Database	Jan-24	
1.6	Transit Access Maps	Sep-24	
1.6	Equitable Transportation Community Explorer Analysis	Aug-24	
2.1	Online traffic count viewer (MS2) updates	Ongoing through FFY24	
2.1	Website update of daily traffic counts	Ongoing through FFY24	
2.2	CMAQ and Greenhouse Gas Analysis	As necessary through FFY24	
2.2	Regional Transportation Model Updates	Ongoing through FFY24	
2.3	GIS mapping to support transportation planning	As needed through FFY24	
2.3	2020 UZA Boundary Assessment	Summer 2024	
2.4	Information Center Reports/ website updates	Ongoing through FFY24	
2.4	Update region wide data indicators	December 2023 and July 2024	
2.4	Regional Housing Trends Analysis	Sep-24	
2.5	PMS Data Collection	Ongoing through FFY24	
3.1	JTC Bicycle and Pedestrian Subcommittee	Monthly through FFY24	Monthly through FFY24
3.1	Bicycle and Pedestrian Counts	Ongoing through FFY24	
3.1	Draft Pioneer Valley On-Road Bike Network Map	Sep-24	
3.1	Bike Commute Week Report	Summer 2024	
3.1	ValleyBike Steering Committee Meetings	Monthly through FFY24	
3.1	Share the Road Sign Inventory	Sep-25	
3.2	Pioneer Valley Walk Audit Map	Dec-23	
3.2	2023 Crash Data Analysis	Jan-24	
3.2	Regional Bicycle and Pedestrian Safety Report	Sep-24	Aug-24
3.3	Union Street Complete Streets Assessment	Summer 2024	
3.3	CMP Freight Bottleneck Updates	Sep-24	
3.4	Congestion Analysis (up to 5 locations)	Aug-24	
3.4	Park and Ride/Truck Stop Occupancy Reports	Ongoing through FFY24	
3.4	Regional Congestion Dashboard	Ongoing through FFY24	
3.4	Regional Causes of Congestion Analysis	Summer 2024	
3.5	Updated Online OCI Maps	Summer 2024	
3.6	Updated PM1 regional targets	Feb-24	

Table 12 – Estimated Product Completion Schedule

Task	Product	Anticipated Completion	Public Engagement
3.7	Non-motorist Safety Study Report(s)	Sep-24	
3.7	Springfield Roosevelt Ave. at Roosevelt Terrace Study	Nov-23	
3.7	Regional Transportation Safety Interactive Map Update	Sep-24	
3.8	Mystery Rider, K-9, On time Performance reporting	Quarterly through FFY23	
3.8	Onboard rider survey data and report	Summer 2024	
3.9	PVTA Schedule Updates	As Needed through FFY24	
3.9	PVTA System Map Update	As Needed through FFY24	
3.9	Regional Transit TIP	May-24	Feb-24
3.10	Paratransit Performance Measures reporting	Monthly through FFY24	
3.10	CPT-HST Plan Update	Sept. 2024 (As Necessary)	
3.11	Regional Electric Vehicle Charging Station Inventory	Summer 2024	
3.11	Pioneer Valley Clean Energy – Climate Action Meetings	Quarterly through FFY24	
3.12	Updated Green Infrastructure Plan Strategies	Ongoing through FFY24	
3.12	Green Infrastructure BMP Technical Memo	Dec-23	
4.1	Valley Development Council Meetings	Quarterly through FFY24	
4.1	Housing Plan Advisory Committee Meetings	Quarterly through FFY24	
4.1	Community Bylaws/Ordinances	As Needed through FFY24	
4.1	MassBuilds community coordination and updates	As Needed through FFY24	
4.1	Regional Housing Coordination and Production Plan	Sep-24	
4.2	Byway Area Committee meetings	As Needed through FFY24	
4.2	Byway-related Tourism Materials	Ongoing through FFY24	
4.3	Local Technical Assistance	As requested through FFY24	As necessary

UPWP EQUITY ASSESSMENT

The Pioneer Valley MPO is required to certify their planning process addresses the major transportation issues facing the region. This certification assures that planning is conducted in accordance with Title VI of the Civil Rights Act of 1964, and requirements of Executive Order 12898 (Environmental Justice). PVPC works cooperatively with MassDOT, the Pioneer Valley Transit Authority (PVTA), Federal Highway Administration (FHWA) and the Federal Transit Administration (FTA) on addressing the principles of Title VI and Environmental Justice in the transportation planning process for the Region.

- The PVMPO method defines "minority" as "the population that is not identified by the census as White-Non-Hispanic" in the 2020 US Census. Of the PVMPO region's 628,075 residents (ACS 2021), 22.75 percent meet this definition of minority.
- The PVMPO method defines a "low income" area as one with a proportion of people living at or below the federally defined poverty level that exceeds the proportion of people in poverty in the region. The percentage of people living in poverty in the Pioneer Valley region is 14.62 percent.
- The MPO identifies persons with Limited English Proficiency (LEP) through analysis of demographic data related to the ability to speak English from the U.S. Census and the American Community Survey (ACS) and Public Use Microdata Sample (PUMS). The PVMPO actively works to identify programs, activities, and services provided by the MPO that are of importance to the general public, and takes reasonable steps to overcome language barriers.

For more information on Equity please refer to the Pioneer Valley MPO website on Civil Rights and Title VI - <u>http://pvmpo.pvpc.org/civil-rights-and-title-vi/</u>

PVPC conducted an equity assessment on the transportation planning tasks completed as part of previous UPWP's. This assessment process has previously been used on the Regional TIP and identifies how regional transportation improvement projects have potentially impacted defined minority and low-income block groups in the region. Analysis of these projects also reflects some of the planning work performed by staff under Task 1.5 - Title VI and Environmental Justice. A scalable map of low income and minority areas in the region is shown on Figure 2 while the TIP project map is shown on Figure 3. A map of planning tasks completed by community from 2015 – 2024 is shown on Figure 4.

Past UPWP's were reviewed to identify the transportation planning tasks that were completed for each of the 43 communities in the PVPC region. Tasks included data collection, planning studies, local technical assistance requests, and regional activities such as the update to the TIP or CMP. All total, 1218 tasks were identified over this timeframe. While the total number of projects for each community is often a function of the size of the community, at least one task was completed for each community. This information is summarized on the Table 13. Tasks completed or estimated to be completed as part of the FFY 2023 and FFY 2024 UPWP have also been included on this table for informational purposes. Completion of these tasks are estimated and additional detail is added at the completion of the federal fiscal year as part of future UPWP's to identify other specific planning work completed such as requested traffic counts, local technical assistance requests, meeting attendance, etc.

Four communities: Middlefield, Montgomery, Plainfield and Russell; were found to have less than five transportation tasks completed over the entire ten year analysis period. PVPC has made efforts to reach out to communities to offer planning assistance such as traffic counts and safety assessments. Recent region-wide efforts such as the Safety Compass report have resulted in the ability to offer community wide data to each of the region's 43 cities and towns. PVPC also sends GIS related data directly to each community for integration into their own system.

The Transportation Tasks Table 13 was annotated to identify communities that have at least one Census Block Group that meets the MPO's definition of a Low Income or Minority Block Group. Similarly, communities with a higher percentage of population that speaks a language other than English were identified. PVPC works in close collaboration with each community to identify opportunities for outreach in the early stages of all planning tasks to engage, inform and involve all interested parties in the planning process. Some examples of how PVPC addressed Social Equity in the regional planning process are provided below:

- In the development of the 2024 RTP, a concerted effort was made to engage the public in person through outreach at local Farmers Markets. The Farmers markets selected were transit accessible and in environmental justice communities. PVPC staff used the "MassDOT Engage Tool" to identify language needs and prepare outreach materials. In addition to offering language specific materials, PVPC staff used "I speak" cards to assist in identifying language preferences. Farmers markets that participate in the Healthy Incentives Program accept SNAP (food stamps) and clients receive \$1 back for each dollar spent on eligible fruits and vegetables at the farmer's market. These incentives contributed to a more diverse public engagement.
- PVPC provides transit surveys performed as part of Task 3.2 Transit System Surveys and Route Implementation in both English and Spanish. Additional languages are available on request.
- Way Finders is an active partner in community building & public engagement, providing the training, tools, and resources to help residents grow into skilled, capable leaders. Wayfinders has trained residents of Springfield's Mason Square on infrastructure advocacy—which brought improvements in street lighting, an improved roundabout at a dangerous intersection and introduced separated bike facilities to neighborhoods. PVPC actively collaborates with Wayfinders on capacity building, around issues related to the built environment, safe street lighting, Bay State Bike Week demonstration projects, and safe routes to school.
- PVPC provided assistance to promote and register people for free access passes for ValleyBike, the regional bikeshare system. Events were held during the Fall of 2021 in the Cities of Holyoke and Springfield, MA to help promote the ValleyBike Access Pass.
- PVPC added Stavros, an organization with a mission to help persons with disabilities and Deaf people develop the tools and skills they need to take charge of their own lives, as a voting member of the JTC in 2019.
- The website for the MPO was recently revised to include translation tools for all LEP languages. All major documents, meeting notices and agendas for MPO related activities include a notice regarding the availability of language translations.

Traffic counting and pavement management data collection have been conducted in PVPC communities as summarized in Tables 14 and 15. In addition to counts completed for MassDOT and as part of ongoing planning studies, PVPC offers two free traffic counts for each member community per calendar year. Traffic counts from 2015 - 2024 were reviewed for each community to determine how much data has been collected across the region and to identify how many communities may not be aware of the traffic counting services that we offer. This information along with the estimated traffic counts for the 2023 and 2024 calendar years is summarized in Table 14. The number of estimated counts will increase as we receive requests from MassDOT and local communities. Traffic counts include both automatic traffic counts and manual turning movement counts.

A wide range of traffic count data has been collected across each of the 43 communities. In general, a higher number of completed traffic counts is an indication that a transportation safety or congestion study was conducted in that community during the calendar year. No traffic counts were performed over the five-year period from 2018-2022 for the Towns of Blandford, Chesterfield, Holland, Montgomery, Southampton and Wales. Two counts have been assumed for each community for 2024 but will be performed earlier if time and budget allow. Less than five traffic counts were performed in another 14 (up from 13) communities. In 2019, PVPC started scheduling traffic counts for communities without recent count data as part of Task 2.1 – Traffic Counting. Upon completion, these counts are sent to the chief locally elected official and JTC representatives. It is estimated a number of these counts can be conducted during the summer of 2023. PVPC also conducts a number of traffic counts in support of the regional transportation model update as budget allows.

PVPC collects pavement distress data for all federal aid eligible roadways in the region. This data is typically collected on a five-year rotation based on roadway miles. A summary is provided in Table 15 and Figure 5. No pavement distress data is currently collected for the Town of Middlefield as there are no federal aid eligible roadways. Pavement distress data is summarized and distributed to each of the remaining 42 communities after it is collected. New pavement data was collected in 2 communities during 2023 to assist in the 2024 update to the Regional Transportation Plan (the lower number of communities is a reflection of the higher amount of federal-aid roadway mileage in these communities). New data will be collected in 12 communities in 2024.

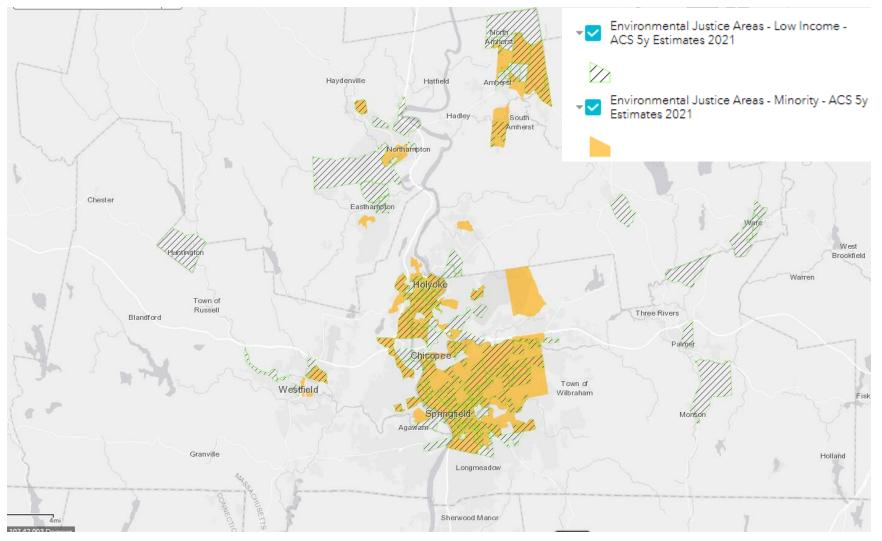


Figure 2 - Low Income and Minority Areas Map

Click here for a higher quality, scalable version of this map.

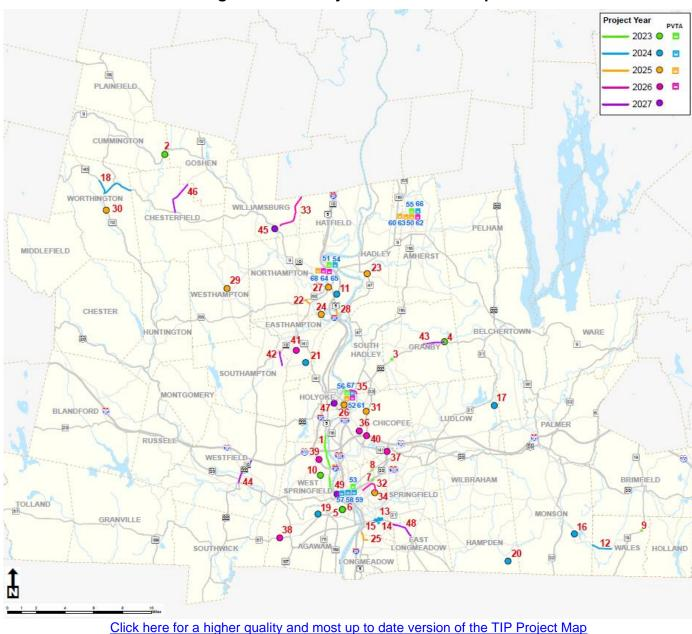
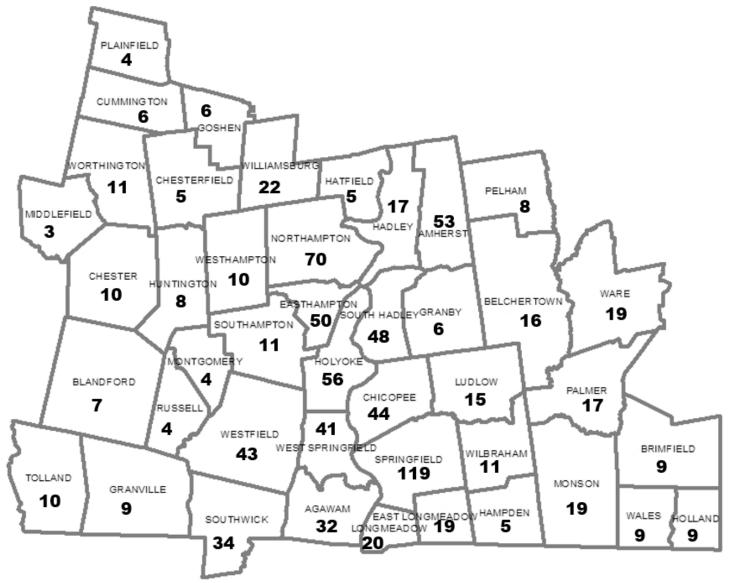


Figure 3 - TIP Project Distribution Map





Planning Activities for 2023 and 2024 are estimated based on current and proposed UPWP Tasks. Transportation Planning Activities included data collection, planning studies, local technical assistance requests, and regional activities such as the TIP and UPWP

*

Community	2015	2016	2017	2018	2019	2020	2021	2022	2023*	2024*	Total
Agawam 1	1	3	5	5	3	1	4	8	1	1	32
Amherst 1 2 3	1	1	2	2	10	12	9	8	8		53
Belchertown 1	3	2	2	2	2	2	3				16
Blandford	1				1	1			1	3	7
Brimfield			1	3	1	1	1	2			9
Chester			3	1	1	1	1	1	2		10
Chesterfield		1		1		1				2	5
Chicopee 1 2 3	3	1	2	3	3	12	11	1	8		44
Cummington		1	1	2	1		1				6
East Longmeadow 1	1	1	3	3	4	2	2	2	1	1	20
Easthampton 1 2	1	1	5	4	11	6	6	7	4	5	50
Goshen	1	1	1	2	1						6
Granby			1			2	2		1		6
Granville		1		3	3	1				1	9
Hadley	2	1	2	2	2	4	2	1	1		17
Hampden		1	1	1			1	1			5
Hatfield 1		1			2			1	1		5
Holland	1	2	1	2				1		2	9
Holyoke 1 2 3	3	6	6	4	6	6	9	8	3	5	56
Huntington 1		1		1	1	1	3	1			8
Longmeadow	1	4	2	1	3	4	2	1		1	19
Ludlow 1 2 3		1	2		4	2	2	4			15
Middlefield					2				1		3
Monson 1			1	1	2	3	3	5	3	1	19
Montgomery			1		1					2	4
Northampton 1 2	4	5	6	6	17	10	10	6	6		70
Palmer 1	3	3	2	2	4	2	1				17
Pelham			1		1	3	1	1	1		8
Plainfield				1	1		1			1	4
Region Wide	30	26	24	26	30	28	29	35	32	34	294
Russell	1				3						4
South Hadley 1 2	2	1	4	2	7	10	9	6	6	1	48
Southampton	1	2	1	1	1		1	1		3	11
Southwick	1	2	3	1	4	7	6	2	8		34
Springfield 1 2 3	10	14	11	8	19	18	12	15	11	1	119
Tolland		1	1	2	2	2	2				10
Wales		1	2	2	1			1		2	9
Ware 1	3	2	2	1	3	4	2	1	1		19
West Springfield 1 2 3	1	3	9	2	9	3	4	4	1	5	41
Westfield 1 2 3		2	5	6	6	6	5	8	4	1	43
Westhampton			1		3	1	3	1	1		10
Wilbraham		2	1	4	2			1	1		11
Williamsburg	1	2	1	2	1	7	7	1			22
Worthington		1	1	2	2	1	3		1		11
Grand Total	76	97	117	111	180	164	158	135	108	72	1218

Table 13 - Transportation Tasks by Community and Year

* Estimated

1 Community with Low Income Block Groups

2 Community with Minority Block Groups

3 This community has a higher probability of requiring translation of documents into a language other than English

Transportation Planning Activities included data collection, planning studies, local technical assistance requests, and regional activities such as the TIP and UPWP.

Table 14 - Traffic Counts by Community and Year

Community	2015	2016	2017	2018	2019	2020	2021	2022	2023*	2024*
Agawam		1	1	12	1	1	2	7		
Amherst	8	4	9	5	9	9	5	8	8	
Belchertown	1				1	1	15			
Blandford										2
Brimfield			4	4		1	1			
Chester	1	4	1	1	1	1	1	1	1	
Chesterfield		2								2
Chicopee	1	13	7	8	1	10	2	1	8	
Cummington		4		2			2			
East Longmeadow	3		1		1	2	1	1	1	
Easthampton	6	8	5	3	6	5	4	7	4	5
Goshen		1		1			1			
Granby	10		1			1	1			
Granville	2				2		1			
Hadley	21	1	1	2	1	2	3	1	1	
Hampden	3	2		2			2			
Hatfield		1			2			1		
Holland										2
Holyoke	3	5	4	2	3	4	5	6	2	5
Huntington	2			1	1	1	2			
Longmeadow		1		23	1	2	2			
Ludlow	6				4	1	1	3		
Middlefield					2					
Monson	3	1	3		2	3	1	3	2	
Montgomery										2
Northampton	10	7	6	8	9	8	8	6	6	
Palmer					2					
Pelham	1		1		1	1		1	1	
Plainfield		1		1			1			
Russell					2					
South Hadley	25	1	26	5	5	8	5	6	5	
Southampton										2
Southwick	14	3	4	13	2	5	15	2	7	
Springfield	9	6	13	6	15	11	19	11	8	
Tolland	3		4	2	2	2	3			
Wales										2
Ware			1		1	2	2			
West Springfield	3	3	1	2	7	2	9	1	1	3
Westfield	6	3	5	2	4	5	4	3	3	
Westhampton	1	4	1	1	3	1	1	1	1	1
Wilbraham	2	3	1		1	1	2	1		
Williamsburg	6	2	1	1	1	4	1		1	1
Worthington	2	1	1	1	1	1	1	1	1	1

* Estimated

Community	2015	2016	2017	2018	2019	2020	2021	2022	2023	2024
Agawam		Х			Х					Х
Amherst	Х		Х	Х		Х				
Belchertown			Х			Х				
Blandford	Х					Х				Х
Brimfield	Х			Х				Х		
Chester		Х					Х			
Chesterfield	Х				Х		Х			
Chicopee	Х					Х				
Cummington	Х				Х					
East Longmeadow	Х			Х	Х					Х
Easthampton		Х	Х				Х			
Goshen	Х				Х	1	1		1	
Granby	Х					Х			1	
Granville	Х					Х				Х
Hadley	Х					Х				
Hampden	Х				Х			Х		
Hatfield	Х		Х				Х			
Holland	Х			Х				Х		
Holyoke	Х		Х	Х			Х			
Huntington	Х			Х			Х			
Longmeadow		Х					Х			Х
Ludlow			Х			Х				
Monson	Х				Х		Х			
Montgomery	Х				Х					Х
Northampton		Х					Х			
Palmer	Х					Х				
Pelham	Х					Х				
Plainfield	Х				Х					
Russell	Х				Х					X
South Hadley	Х		Х	Х		X			1	
Southampton	Х		Х		Х					Х
Southwick	Х				Х					X
Springfield	Х				Х				X	
Tolland	X				X					X
Wales	X			Х				Х		
Ware	X					X	1		1	
West Springfield		X			Х					X
Westfield	Х				X					X
Westhampton	X			X			X			
Wilbraham	X			X		1			X	
Williamsburg	X			X			X		~ ~	
Worthington	X				Х					-

* There are no Federal Aid Eligible Roads in the Town of Middlefield

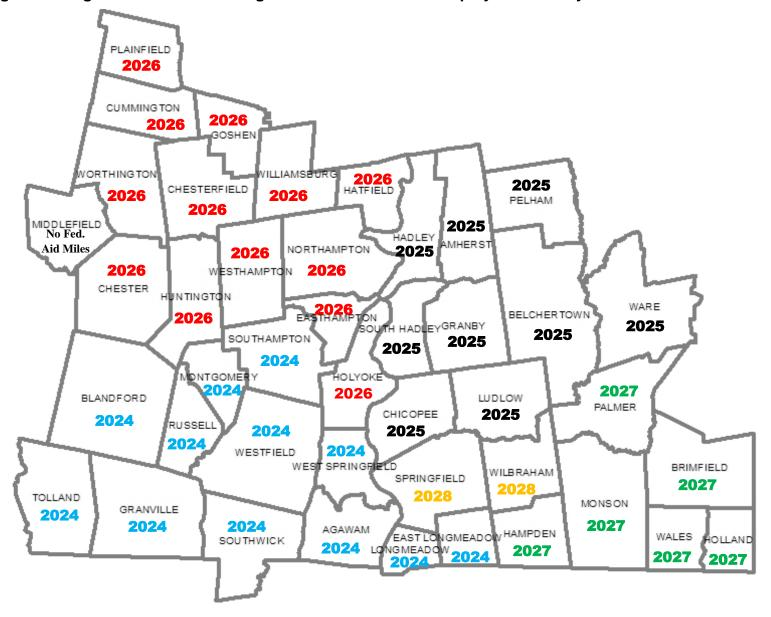


Figure 5 - Regional Pavement Management Data Collection Map by Community and Federal Fiscal Year

PLANNING ACRONYMS

3C - Continuing, Comprehensive, and Cooperative Planning AADT - Average Annual Daily Traffic AASHTO - American Association of State Highway and **Transportation Officials** ADA - Americans with Disabilities Act (1990) ADT - Average Daily Traffic AFV - Alternative Fuel Vehicles AQ - Air Quality ATR - Automatic Traffic Recorder AVR - Average Vehicle Ridership **BAPAC** - Barnes Aquifer Protection Advisory Committee **BID** - Business Improvement District BIL - Bipartisan Infrastructure Law **BLOS** - Bicycle Level of Service **BMP** - Best Management Practice BMS - Bridge Management System CAAA - Clean Air Act Amendments of 1990 **CBD** - Central Business District CDBG - Community Development Block Grant CDC - Centers for Disease Control **CEDS** - Comprehensive Economic Development Strategy CIP - Capital Improvements Plan (or Program) **CFR** – Code of Federal Regulations CMAQ - Congestion Mitigation and Air Quality Improv. Program **CMP** - Congestion Management Process CNG - Compressed Natural Gas CO - Carbon Monoxide COG - Council of Governments Comm-PASS - Commonwealth Procurement Access and Solicitation System **CPA** - Community Preservation Act **CPTC** - Citizen Planner Training Collaborative **CRCOG** - Capitol Region Council of Governments CSO - Combined Sewer Overflow DCR - Department of Conservation and Recreation **DEP** - Department of Environmental Protection DHCD - Department of Housing and Community Development **DLTA** - District Local Technical Assistance **DOT** - Department of Transportation DPW - Department of Public Works E.O. - Executive Order EDC - Economic Development Council EDC - Every Day Counts **EIR** - Environmental Impact Report EIS - Environmental Impact Statement EJ - Environmental Justice **ENF** - Environmental Notification Form EOA - Economic Opportunity Area EEA - Executive Office of Energy and Environmental Affairs EPA - Environmental Protection Agency FA - Federal Aid FAST - Fixing America's Surface Transportation Act FC - Functional Classification (of roadways) FHA - Federal Housing Administration FHWA - Federal Highway Administration FRCOG - Franklin Regional Council of Governments FRTA - Franklin Regional Transit Authority FTA - Federal Transit Administration FY - Fiscal Year FFY – Federal Fiscal Year GHG - Greenhouse Gas GIS - Geographic Information System GPS - Global Positioning System HOV - High Occupancy Vehicle

HSIP - Highway Safety Improvement Program HUD - U.S. Department of Housing and Urban Development IIJA - Infrastructure, Investment and Jobs Act ISTEA - Intermodal Surface Transportation Efficiency Act ITS - Intelligent Transportation Systems JARC - Job Access and Reverse Commute JLSB - Jacob's Ladder Scenic Byway JLT - Jacob's Ladder Trail JTC - Joint Transportation Committee LEP - Limited English Proficiency LOS - Level of Service LPMS - Local Pavement Management System LRV - Light Rail Vehicle LTA - Local Technical Assistance M.G.L. - Massachusetts General Laws MAP 21 - Moving Ahead for Progress in the 21st Century MARPA - Massachusetts Assoc. of Regional Planning Agencies MassDOT - Massachusetts Department of Transportation MassGIS - Massachusetts Geographic Information System MEPA - Massachusetts Environmental Policy Act **MMA** - Massachusetts Municipal Association MOA - Memorandum of Agreement MOU - Memorandum of Understanding MPA – Metropolitan Planning Area MPO - Metropolitan Planning Organization MUTCD - Manual of Uniform Traffic Control Devices NFA - Non-Federal Aid NHS - National Highway System NHTSA - National Highway Traffic Safety Administration NOx - Nitrogen Oxide NTSB - National Transportation Safety Board **OCI** - Overall Condition Index (Pavement) **OTP** – Office of Transportation Planning (MassDOT) **PBPP** – Performance Based Planning and Programming PEB - Potential for Everyday Biking PCI - Pavement Condition Index PL - [Metropolitan] Planning Funds **PMS** - Pavement Management System PPP - Public Participation Process/Plan PTASP - Public Transportation Agency Safety Plan **PVTA** - Pioneer Valley Transit Authority **QVCDC** - Quaboag Valley Community Development Corp. **REB** - Regional Employment Board **RIF** - Roadway Inventory Files RPA - Regional Planning Agency RTA - Regional Transit Authority RTP - Regional Transportation Plan SAFETEA-LU - Safe, Accountable, Flexible, Efficient Transportation Equity Act: A Legacy for Users SBA - Small Business Administration SIP - State Implementation Plan (for air quality) SKC - Sustainable Knowledge Corridor SOV - Single Occupancy Vehicle SPR - Statewide Planning and Research Funds STIP - Statewide Transportation Improvement Program STP - Surface Transportation Program TAM - Transit Asset Management TAZ - Traffic Analysis Zone TDM - Transportation Demand Management TEC - Transportation Evaluation Criteria TIP - Transportation Improvement Program TMA - Transportation Management Area TMC - Turning Movement Count **TND** - Traditional Neighborhood District

- TOD Transit Oriented Design (or Development)
- TRB Transportation Research Board
- TRO Trip Reduction Ordinance

TSM - Transportation Systems Management

TTTR - Truck Travel Time Reliability

UMass - University of Massachusetts

UPWP - Unified Planning Work Program

USC – United States Code

USDOT-United States Department of Transportation

PREVIOUS TRANSPORTATION STUDIES

Agawam Safety Study - Pine Street at Barry Street Agawam/West Springfield Route 147 Improvement Project Analysis At-Grade Rail Crossing Study Before and After Congestion Studies - Roosevelt Avenue at Island Pond Road and Alden Street Before and After MassPike Toll Plaza Removal Analysis Belchertown Main and Park Streets Congestion Study Bike Share Scope of Work and Station Locations Blandford Local Pavement Management Report Bliss Street at Williams Street Transportation Study -Longmeadow Brimfield Safety Study CMAQ and Greenhouse Gas Analysis CMP Corridor and Bottleneck Updates Coordinated Public Transit Human Service Transportation Plan and Updates Cottage Street, Robbins Road and Industry Avenue Intersection: Springfield Safety Study Critical Infrastructure Vulnerability Assessment Depot Street/Sheep Pasture/Powder Mill Road Safety Study Easthampton - Route 10 at South Street Intersection Study EJ and Title VI Reports to MassDOT Final At-Grade Shared-use Path Crossing Safety Study GHG Analysis for Major Corridors Green Infrastructure Retrofit Mapping High Speed Tolling Analysis for Massachusetts Turnpike Holyoke RR Underpass Safety Study I-391 Ramp Congestion Study I-91 Corridor Planning Study – Existing Conditions I-91 SB Congestion Analysis JTC Bylaws and Updates Longmeadow Local Pavement Management Report Low Clearance RR Underpass Inventory Ludlow Local Pavement Management Report Manhan Rail Trail User Survey Report MassDOT Crash Data Updates Merrick/Memorial Plan Phases 1 and 2 Mobility Chapter – Southampton Master Plan Monson Local Pavement Management Report Monson Pedestrian Study Online Regional Bike Map and Updates Palmer Shuttle Survey Palmer Sidewalk Inventory Paratransit User Survey Pine Street Congestion Study - Florence, MA Pioneer Valley Annual Unified Planning Work Program and Amendments Pioneer Valley Bike Commute Week Coordination and Reporting

UZA – Urbanized Area

- VMT Vehicle Miles Traveled
- VOC Volatile Organic Compound

VOR - Vehicle Occupancy Rate

VPI – Virtual Public Involvement

WBE - Women-owned Business Enterprises

WRWA - Westfield River Watershed Association

WRWSAC - Westfield River Wild & Scenic Advisory Committee

ZBA - Zoning Board of Adjustment (or Appeals)

Pioneer Valley Regional Transportation Plan and Updates **Pioneer Valley Trail Map** Pioneer Valley Transportation Improvement Program and Amendments Pleasant Street Congestion Study - Holyoke, MA Project Development Process Primer Video Public Participation Plan and Updates **Public Participation Survey** PVPC Community and Facility Profiles (various) **PVPC Green Tips PVPC/CRCOG MOU and Updates PVTA Mystery Rider Reports PVTA Non-Rider Survev** PVTA Northern Tier On-Board Survey **PVTA Schedule Changes and Updates** PVTA Southern Service Area Customer Satisfaction Survey **PVTA Southern Tier Route Survey PVTA Title VI Updates** Regional Affordable Housing Survey **Regional Culvert Assessments Regional Data Indicators Update Regional Freight Congestion Survey** Regional Pavement Management Report Update Regional Performance Measures Updates **Regional Safety Compass Regional Saturation Flow Rate Report** Regional Top 100 High Crash Intersection Reports **Regional Traffic Counting Program Reports** Regional Transportation Model - Report on Future Traffic Projections Route 10 Build Out Analysis - Easthampton Route 202 at Amherst Street Traffic Signal Warrant Analysis Route 9 (Federal Street) at Bay Road Safety Study -Belchertown, MA Route 9 (Locust Street) at Hatfield Street Safety Study -Northampton, MA Route 9 Safety and Livability Study South Hadley Intersection Summary Report Southampton Local Pavement Management Study Southwick Rail Trail/Columbia River Greenway Rail Trail User Survey Springfield Crash Data Analysis Springfield Page Blvd at Bircham St. Study Springfield St. James at Worthington Study State Freight Plan Advisory Committee State of the Pioneer Valley Update Technical Report: Community Green House Gas Emissions Technical Report: Impacts of Roadway Improvements: A 2040 Future Scenarios Comparison. Transit Mystery Rider Reports

Transportation Evaluation Criteria (TEC), Assessment and Updates

Transportation Impacts on Route 20 of the Brimfield Antique Shows

Union Station Roadway Safety Audit

Updates to Regional Data Indicators Updates to the Regional Transportation Model

Valley Vision ToolBox and Updates Valley Vision Update ValleyBike Assessment Reports Years 1-4 Ware Shuttle Survey West Springfield Route 20 Safety Study Williamsburg Pedestrian Safety Study

STUDIES COMPLETED AS PART OF THE FY 2023 UPWP

Study	Regional Goal Met
Community and Facility Profiles (various)	Economic Productivity
Local Technical Assistance Requests (various)	Various
MassDOT Crash Data Updates	Safety
CMP Corridor and Bottleneck Updates	Operations and Maintenance
EJ and Title VI Reports to MassDOT	Environmental Justice
CMAQ and Greenhouse Gas Analysis	Climate Change, Environment
Mystery Rider Reports	Quality of Life
PVTA Schedule Changes and Updates	Intermodal Access, Multimodal Choices
TEC Evaluation Criteria Assessment and Updates	Cost Effectiveness
Regional Traffic Counting Program	Operations and Maintenance
FFY2024 Unified Planning Work Program	Various
FFY 2024 – 2028 Transportation Improvement Program	Cost Effectiveness, Operations and Maintenance
FFY 2023 TIP Amendments	Cost Effectiveness, Operations and Maintenance
Public Participation Plan Update	Coordination
Regional Data Indicators Update	Economic Productivity
ValleyBike Year 5 Assessment Report	Multimodal Choices
Updates to the Regional Transportation Model	Operations and Maintenance
Transit Schedule Updates	Intermodal Access, Multimodal Choices
CMP Corridor Updates	Operations and Maintenance
Regional Performance Measures Updates	Various
PVTA Title VI Update	Environmental Justice
2023 Bike Commute Week	Multimodal Choices
2024 Pioneer Valley Regional Transportation Plan	All
Location Specific Congestion Analysis	Operations and Maintenance
Park and Ride/Truck Stop Occupancy Reports	Intermodal Access, Multimodal Choices
Regional Congestion Dashboard Updates	Operations and Maintenance
Pioneer Valley Public Participation Plan Update	Coordination, Environmental Justice
RTP outreach brochure	Coordination, Environmental Justice
RTP Website	Coordination, Environmental Justice
Pioneer Valley On-Road Bike Network Map	Multimodal Choices
Freight Bottleneck Updates	Intermodal Access, Operations and Maintenance
Pavement OCI maps	Operations and Maintenance
Mill and Cooper Street Safety Study, Agawam, MA	Safety
Roosevelt Avenue with Roosevelt Terrace Safety Study,	Safety
Springfield, MA	
PVTA Onboard rider survey data and report	Intermodal Access, Multimodal Choices
PVTA bus stop consolidation planning	Intermodal Access, Multimodal Choices
Paratransit Appeals Decision letters	Environmental Justice, Intermodal Access
RTP Focus Groups	Various
Pioneer Valley Clean Energy Climate Action committee	Energy Efficiency, Climate Change
Green Infrastructure Toolkit updates	Land Use, Climate Change
Updated Land Use and Housing Toolkit elements	Land Use
Valley Development Council	Land Use, Economic Productivity
Housing Plan Advisory Committee	Land Use, Environmental Justice

FUNDING SUMMARY

Transportation Funding Value		% of	Overall Funding	Value	% of
		Total			Total
FHWA PL (80%)	\$1,354,705.00	66.79%	FHWA PL (80%)	\$1,354,705.00	17.74%
MassHighway PL (20% match)	\$338,676.00	16.70%	MassHighway PL (20% match)	\$338,676.00	4.43%
FTA Section 5307 (80%)	\$248,000.00	12.23%	FTA Section 5307 (80%)	\$248,000.00	3.25%
PVTA Section 5307 (20% match)	\$62,000.00	3.06%	PVTA Section 5307 (20% match)	\$62,000.00	0.81%
Local Funds (includes in-kind)	\$25,000.00	1.23%	Local Funds (includes in-kind)	\$25,000.00	0.33%
Total	\$2,028,381.00	100.00%			
Other Funding	Value	% of			
		Total			
Other Commonwealth of Massachusetts	\$848,248.00	15.12%	Other Commonwealth of Massachusetts	\$848,248.00	11.11%
Massachusetts DEP	\$1,535,000.00	27.36%	Massachusetts DEP	\$1,535,000.00	20.10%
US Department Health/Human Services	\$203,000.00	3.62%	US Department Health/Human Services	\$203,000.00	2.66%
US Economic Development Administration	\$70,000.00	1.25%	US Economic Development Administration	\$70,000.00	0.92%
Other Federal Revenue	\$100,000.00	1.78%	Other Federal Revenue	\$100,000.00	1.31%
Local Revenue	\$2,637,376.00	47.01%	Local Revenue	\$2,637,376.00	34.53%
Local Assessments	\$114,676.00	2.04%	Local Assessments	\$114,676.00	1.50%
Loan Repayment/Recapture	\$100,000.00	1.78%	Loan Repayment/Recapture	\$100,000.00	1.31%
Other	\$1,700.00	0.03%	Other	\$1,700.00	0.02%
Total	\$5,610,000.00	100.00%	Total	\$7,638,381.00	100.00%

Table 16 – Summary of Annual Funding for the Pioneer Valley Planning Commission

SUMMARY OF COMMENTS ON THE DRAFT UPWP

Page	Comment	From	Response

Table 17 – Comments Received on the Draft FY2024 UPWP

MPO ENDORSEMENT

Endorsement of the FFY 2024 UPWP is anticipated at the May 23, 2023 meeting of the Pioneer Valley MPO.

APPENDIX

Pioneer Valley Planning Commission Traffic Counting Program

DATA COLLECTION

The Pioneer Valley Planning Commission collects transportation data on the movement of people and vehicles across specific points in the region. This information is often used as the basis for transportation planning studies but has a wide variety of applications and uses. The following provides a summary of the type of data collected, current data collection policies and the equipment used for data collection.

- 1. Data collected
 - a) Daily traffic count data is collected using Automatic Traffic Recorders (ATRs). Data is collected on a weekday for a minimum of 48 hours. All ATRs are capable of counting traffic volume, speed, vehicle class and gap data. Select ATRs are capable of classifying bicycles.
 - b) Intersection Turning Movement Counter (TMC) Counts are performed at intersections during the peak hours of travel (typically 7-9 AM and 4-6 PM). TMCs are counted in 15-minute intervals. Bicycles, pedestrians and trucks are all counted separately from passenger vehicles as part of all TMCs.
 - c) Bicycles and pedestrians are counted on shared use paths using a passive infra-red signal detector.
 - d) Pedestrians are manually counted at high volume locations during peak hours.
- 2. Data Collection Policies
 - a) PVPC performs traffic counts at specific locations as requested by MassDOT. The location of these counts is updated annual by MassDOT. The counts are conducted throughout the counting season. PVPC conducts traffic counts for areas subject to seasonal traffic variation such as schools, colleges, and special events during the appropriate time period to obtain average traffic volumes.
 - b) PVPC selects its own traffic count locations to supplement data collection activities required as part of ongoing corridor studies, the regional congestion management system, the regional pavement management system, and the regional transportation model.
 - c) PVPC collects bicycle and pedestrian volume counts for shared use paths, pedestrian counts on urban sidewalks and bicycle volumes on dedicated bike lanes in consultation with the JTC Bicycle, Pedestrian, and Complete Streets subcommittee.
 - d) A member community may request traffic counts under PVPC's LTA program. Under PVPC's current policy, each community is eligible to receive up to two free traffic counts per calendar year. After this member communities are charged for each count based on PVPC's actual cost.
 - e) Private organizations are charged for traffic counts based on PVPC's flat hourly rate.
- 3. Equipment
 - a) 11 Apollyon traffic recorders Jamar Technologies, Inc.
 - b) 2 Cycles Plus traffic recorders (provides bicycle lane data) Jamar Technologies, Inc.
 - c) 4 DB-100, 1 DB-400, and 1 TDC Ultra turning movement counters Jamar Technologies, Inc.
 - d) 1 traffic recorder testing unit. All recorders are certified prior to the start of the counting season as required by MassDOT.

- e) 3 passive infra-red signal detectors (TRAFx and ECO) with a data logger to collect volume counts.
- f) 1 COUNTcam 2 portable traffic video recorder.
- g) 2 Count Stick Radar Counters.
- 4. Data
 - a) All traffic counts are uploaded to the MassDOT MS2 site on a regular basis during the counting season. Bicycle and pedestrian count data are also shared with MassDOT. Copies of completed counts are distributed to member communities as they are finalized.

Pavement Management System Program

PVPC undertakes an ongoing Regional Pavement Management System Program. A Pavement Management System (PMS) is a systematic process that collects and analyzes roadway pavement information for use in selecting cost-effective strategies for providing and maintaining pavements in serviceable condition. The role of PMS is to provide an opportunity to improve roadway conditions, and to help make cost-effective decisions on maintenance priorities and schedules.

- 1. Regional Pavement Management
 - a) The roadway network covered by the regional PMS includes all urban and rural Federal-Aid eligible highways of the 43 cities and towns in the region constituting approximately 1,400 miles.
 - b) The region is divided into several sub-region areas with data collection activities performed on a 3 or 4-year rotational basis.
 - c) The regional PMS inventories the existing federal aid roadway network, records the pavement maintenance history for the network, and uses the pavement distress data collected to identify regional needs and maintenance activities.
- 2. Local Pavement Management
 - a) This program aims to provide the region's 43 communities with the knowledge and ability to effectively administer their available roadway improvement funds. It expands on the regional program to include all roadways maintained by the community. Communities are charged a fee for this service based on their roadway mileage.
- 3. Software
 - a) PVPC utilizes the Pavement Management software program Cartegraph OMS developed by Cartegraph Systems. Cartegraph OMS assesses the present pavement conditions and forecasts them annually based on historically derived roadway deterioration curves. Budget scenarios can be developed to identify the impact of various investments on pavement condition.
 - b) Cartegraph OMS uses an Overall Condition Index (OCI) as a measurement of roadway serviceability and as a method to establish performance criteria.
- 4. Pavement Distress Data
 - a) Pavement distress data is collected via a windshield survey and is based on accepted federal standards.

Table 18 –2023 MassDOT Traffic Count Locations

STATION	ROUTE/STREET	CITY/TOWN	LOCATION
1132	RTE. 20	CHESTER	WEST OF MIDDLEFIELD RD.
1136	RTE.143	WORTHINGTON	WEST OF RTE.112
2077	STAGE RD.	WESTHAMPTON	WEST OF EASTHAMPTON RD.
2086	FLORENCE ST.	NORTHAMPTON	WEST OF RTE.9
2087	FLORENCE RD.	NORTHAMPTON	SOUTH OF SPRING ST.
2093	BRIDGE RD.	NORTHAMPTON	EAST OF NORTH MAIN ST.
2096	MAIN ST.	NORTHAMPTON	WEST OF CENTER ST.
2100	E. LEVERETT RD.	AMHERST	AT LEVERETT T.L.
2102	N. MAPLE ST.	HADLEY	SOUTH OF MT.WARNER RD.
2106	AMHERST RD.	PELHAM	WEST OF RTE.202
2109	STRONG ST.	AMHERST	EAST OF EAST PLEASANT ST.
2110	E. PLEASANT ST.	AMHERST	SOUTH OF EASTMAN LANE
2111	HENRY ST.	AMHERST	SOUTH OF PINE ST.
2112	AMITY ST.	AMHERST	WEST OF LINCOLN AVE.
2113	SHAYS ST.	AMHERST	WEST OF MIDDLE ST.
2114	MASS. AVE.	AMHERST	WEST OF NORTH PLEASANT ST.
2115	SOUTH ST.	EASTHAMPTON	NORTH OF MAIN ST. (RTE.10)
2116	PARK ST.	EASTHAMPTON	SOUTH OF SOUTH ST.
2118	LOUDVILLE RD.	EASTHAMPTON	EAST OF TORREY ST.
2121	EVERETT ST.	EASTHAMPTON	EAST OF ADAMS ST.
2122	E. PLEASANT ST.	AMHERST	NORTH OF EASTMAN LANE
2124	LOWER WESTFIELD ST	HOLYOKE	WEST OF INGLESIDE RD.
2126	CABOT ST.	HOLYOKE	EAST OF HIGH ST.
2130	RTE. 47	SOUTH HADLEY	AT HADLEY T.L.
2134	SILVER ST.	SOUTH HADLEY	AT GRANBY T.L.
2135	EAST ST.	SOUTH HADLEY	NORTH OF RTE.202
2136	GAYLORD ST.	SOUTH HADLEY	WEST OF RTE.116
2140	SYREK ST	CHICOPEE	AT SOUTH HADLEY T.L.
2166	RTE. 10 & 2O2	SOUTHWICK	AT CONNECTICUT S.L.
2168	FOSTER RD.	SOUTHWICK	SOUTH OF RTE.57
2174	MILL ST.	WESTFIELD	SOUTH OF COURT ST.
2175	HIGH ST.	WESTFIELD	NORTH OF COURT ST.
2176	SHAKER RD.	WESTFIELD	SOUTH OF RTE.187
2178	PORTER RD.	EAST LONGMEADOW	WEST OF ALLEN ST.
2180	ARMORY ST.	SPRINGFIELD	SOUTH OF WORTHINGTON ST.
2181	RIVERSIDE RD.	SPRINGFIELD	NORTH OF RTE.20
2182	BOSTON RD.	SPRINGFIELD	WEST OF RTES. 20 & 20A NORTH OF GOODWIN ST.
2184	PINEVALE ST. BIRCHLAND AVE.	SPRINGFIELD SPRINGFIELD	SOUTH OF GOODWIN ST.
2188	LONGHILL RD.	SPRINGFIELD	SOUTH OF WILBRAHAW RD.
2190 2193	SOUTH BRANCH PKWY.	SPRINGFIELD	EAST OF WILDWOOD AVE.
2193	HICKORY ST.	SPRINGFIELD	EAST OF WILDWOOD AVE.
2194	PEASE AVE.	WEST SPRINGFIELD	EAST OF AMOSTOWN RD.
2204	STATE ST.	NORTHAMPTON	NORTH OF BRIGHT ST.
2219	CLARK AVE.	NORTHAMPTON	EAST OF NEW SOUTH ST.
2223	BRIDGE ST.	SOUTH HADLEY	BTWN. MAIN & LAMB STS.
2241	CONGAMOND RD.	SOUTHWICK	EAST OF RTE. 10 & 202
2242	DEPOT ST.	SOUTHWICK	EAST OF RTE. 10 & 202
2845	CENTER ST.	CHICOPEE	SOUTH OF CABOT ST.
2846	SPRINGFIELD ST	CHICOPEE	NORTH OF FRONT ST
	- ···································		

Table 19 –2023 MassDOT Traffic Count Locations (cont.)

STATION	ROUTE/STREET	CITY/TOWN	LOCATION
2847	GROVE ST	CHICOPEE	SOUTH OF CHURCH ST
2848	GROVE ST	CHICOPEE	NORTH OF CHURCH ST
2849	CHURCH ST	CHICOPEE	EAST OF GROVE ST
2850	GRATTAN ST	CHICOPEE	WEST OF BRIDGE ST
2855	JAMES ST	CHICOPEE	EAST OF RTE. 33
3243	MAIN ST.	MONSON	EAST OF RTE.32
3244	HIGH ST.	MONSON	WEST OF RTE.32